

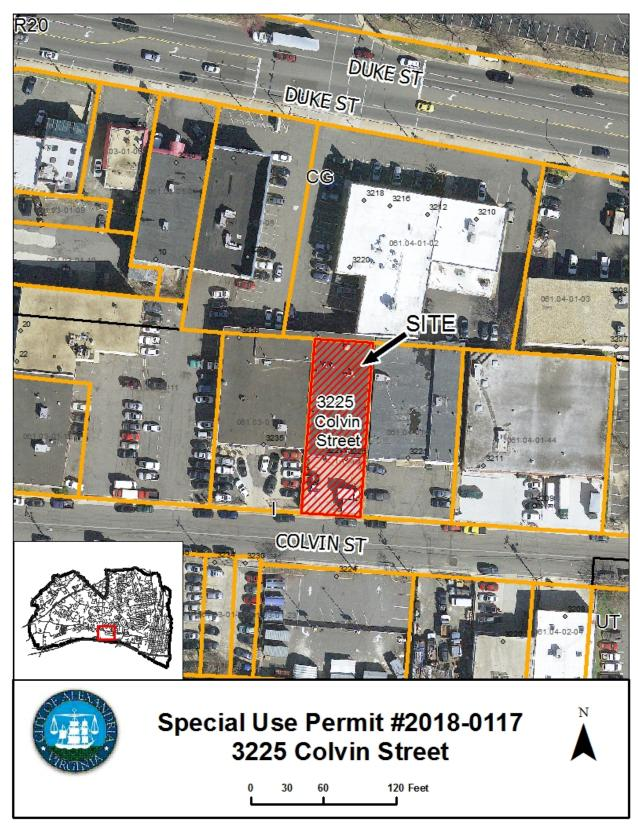
## Special Use Permit #2018-0117 3225 Colvin Street DC Poultry Market Corporation

Application	General Data	
Request: Public hearing and	<b>Planning Commission</b>	March 5, 2019
consideration of a request for a	Hearing:	
special use permit to operate a retail	City Council	March 16, 2019
shopping establishment and a	Hearing:	
butchery with live poultry.		
Address: 3225 Colvin Street	Zone:	I / Industrial Zone
<b>Applicant:</b> DC Poultry Market	Small Area Plan:	Taylor Run/Duke Street
Corporation		

**Staff Recommendation:** APPROVAL subject to compliance with all applicable codes and ordinances and the recommended permit conditions found in Section III of this report.

Staff Reviewer: Chrishaun Smith, CZA, Urban Planner, <a href="mailto:shaun.smith@alexandriava.gov">shaun.smith@alexandriava.gov</a>

**PLANNING COMMISSION ACTION, MARCH 5, 2019:** On a motion by Vice Chair Wasowski, seconded by Commissioner Brown, the Planning Commission voted to recommend approval of Special Use Permit #2018-0117, as submitted. The motion carried on a vote of 7-0.



PROJECT LOCATION MAP

### I. DISCUSSION

The applicant, DC Poultry Market Corporation, requests Special Use Permit approval to operate a retail shopping establishment and a butchery with live poultry at 3225 Colvin Street.

## **SITE DESCRIPTION**

The subject property is one lot of record with 50 feet of frontage on Colvin Street, a depth of 145 feet and a lot area of 7,250 square feet. The lot is developed with a one-story commercial building, which is comprised of one tenant space with a loading dock. The property is surrounded by a mixture of low-scale commercial and industrial uses.



Figure 1: Façade View

### BACKGROUND

According to Real Estate Assessments, the building was constructed in 1963, with multiple light industrial tenants occupying this space periodically since its construction. Prior to the adoption of the 1992 Zoning Ordinance, the property was zoned I-1, industrial. There have been no prior special use permits approved for the property.

### PROPOSAL

The applicant, DC Live Poultry Market Corporation, requests SUP approval to operate a retail shopping establishment and a butchery with live poultry in a building of 5,245 square feet. DC Live Poultry Market Corporation, a family-owned operation which was founded as Saba Live Poultry in 1998, operates at 14 locations nationwide, including several locations in New York, Connecticut, Pennsylvania, California, and Florida. According to the business plan for the establishment, the applicant would operate a butcher shop where the halal method of meat preparation would be applied using live poultry.

The space for the operation of the business will be compartmentalized into sections based on the business functions. Approximately 864 square feet of the space would be used for customer interaction, with a waiting area, counter and office. Upon entry, a customer would be guided to the rear of the building, where the live poultry would be warehoused. Customers would select their animal of choice and proceed to the waiting area. Subsequently, the selected animal would be moved to the processing area. After the animal has been processed, it would be brought to the

customer waiting area for review and payment by the customer.

Elements of the applicant's proposal are:

Hours of Operation: 8 a.m. to 8 p.m., daily

<u>Customers:</u> Approximately 30-50 per day

Supply Delivery Hours: 6 a.m. to 10 a.m., three times per week

Employees: Three to five employees per day

<u>Delivery:</u> No customer delivery service will be offered.

Noise: Typical retail shopping establishment noise to be expected. All

poultry shall be located at all times within the interior of a concrete

block building with no windows.

Trash/Litter: Up to one hundred pounds of trash would be generated each day and

would be stored inside the building. The applicant would remove the trash from the tenant space daily. All biodegradable materials would be stored inside the building in designated refrigerated sections to prevent odor and contamination. All biodegradable waste would be removed daily by an independent disposal company. In addition, the applicant would maintain the area surrounding the store and pick up

litter in the front and rear of the property.

## **PARKING**

The subject property is located within the Enhanced Transit Area and is subject to the parking standards of Section 8-200(A)(16)(a) for retail shopping establishments and other similar uses. Pursuant to this section, with a 5,245 square foot building, the applicant shall provide a minimum parking requirement of .25 spaces per 1,000 square feet of floor area (1.25 parking spaces) with a maximum parking allowance of four spaces per 1,000 square feet (nine parking spaces). As the site currently provides four parking spaces, the use would be in compliance with the minimum parking requirements of the Zoning Ordinance.

## **ZONING/MASTER PLAN DESIGNATION**

While the business practice is similar to a retail shopping establishment, the overnight keeping of live animals is not currently a listed use within the Zoning Ordinance. However, within Section 4-1203(V) of the Zoning Ordinance, any use not currently listed elsewhere in the ordinance may be permitted to operate within the industrial zones of the city with approval of a special use permit.

The proposed use is within the boundaries of the Taylor Run/Duke Street Small Area Plan section of the Master Plan. The Taylor Run/Duke Street Small Area Plan designates this property for a variety of light industrial and auto-oriented commercial/retail uses. The location of this retail use with live poultry would be compatible with the existing commercial and industrial nature of the corridor.

### II. STAFF ANALYSIS

Staff supports the applicant's request to operate a retail shopping establishment and a butchery with live poultry. The proposed use would be the first of its kind within the city limits and would provide a convenient location for residents in the city and throughout the region to access halal meat. The proposed use is located within an area with a mixture of commercial and industrial uses and would have low impact on residential uses within the city.

Per City Code Section 5-7-2, it shall be unlawful for any person to keep or allow to be kept within the city, within 20 feet of any residence, any fowl. Because this property is not located within 200 feet of a residential use within the city, the operation of this business would be in compliance with city code requirements for keeping poultry. The nearest residential properties are located approximately 700 feet away. In addition to city code requirements, the applicant would be required to obtain all state licenses as required by the Health Department and the Virginia Department of Agriculture and Consumer Services (VDACS). These state licensing provisions are listed within the Health Department comments section of the staff report.

Staff has also analyzed the request according to the requirements of the Zoning Ordinance and all applicable regulations:

## **Parking**

The applicant's business is in compliance with the minimum parking requirements of the Zoning Ordinance and would unlikely increase parking demand due to the small nature of the business, and the presence of multi-modal car and bus transportation to the site. Further, the applicant shall encourage employees to take public transportation (Condition #10) and direct patrons to alternative forms of transportation to the site (Condition #11).

## Litter

As there is no access to the rear of the building where the property owner stores trash in a dumpster, that applicant would deposit the trash inside the building and remove it daily from the establishment via the loading dock, as mandated in Conditions #5 and #12. This would not result in an increase in outdoor trash storage at the rear of the property.

### Odors and Noise

The facility is a cinderblock warehouse building, sited away from residential properties. In addition, the space used for the storage of live animals does not have windows, which shall further reduce odors and noise. In order to alleviate concerns regarding odors and noise, the applicant shall be required to warehouse all live poultry within the building at all times. All animal waste and other biodegradable materials shall be stored in refrigerated sections that will reduce odor and contamination. Conditions #5 and #6 address odor and noise concerns.

## <u>Delivery</u>

The applicant has indicated that it would receive deliveries over a brief timeframe via delivery of live poultry from 6 a.m. until 10 a.m., daily. The delivery arrangements, as stated in Condition #7, limit delivery of goods and poultry to the loading dock of the property. Furthermore, Condition #16 prohibits the delivery of goods between the hours of 11 p.m. and 6 a.m. The unloading of poultry would not impact adjacent businesses. The loading dock is located interior to the property, with ample loading space for a delivery vehicle.

Subject to the conditions in Section III of this report, staff recommends approval of the Special Use Permit Request.

## Answers to additional questions:

Following the March 16<sup>th</sup>, 2019 public hearing, there were additional questions that were raised regarding the operation of the facility, including licensing requirements, zoning determination of use, and mitigation of impacts. Staff has provided additional analysis of those concerns that has been included in the City Council memo dated March 21, 2019.

### III. RECOMMENDED CONDITIONS

- 1. The Special Use Permit shall be granted to the applicant only or to any business or entity in which the applicant has a controlling interest (P&Z)
- 2. The indoor hours of operation for the establishment shall be limited to 8 a.m. to 8 p.m., seven days a week. (P&Z)
- 3. The applicant shall post the hours of operation at the entrance of the business. (P&Z)
- 4. The storage of live animals shall be restricted to poultry. (P&Z)
- 5. Litter on the site and on public rights-of-way and spaces adjacent to or within 75 feet of the premises, including the rear alley, shall be picked up at least once a day and at the close of business, and more often if necessary, to prevent an unsightly or unsanitary accumulation, on each day that the business is open to the public. (P&Z)
- 6. All live poultry for sale shall be stored inside of the building at all times. (P&Z) (T&ES)
- 7. Loading and unloading of goods and live poultry for sale shall be permitted only within the loading dock located on the property. (P&Z)
- 8. Supply and live poultry deliveries, loading, and unloading activities shall not occur between the hours of 11 p.m. and 6 a.m. (P&Z) (T&ES)
- 9. The applicant shall require its employees who drive to use off-street parking. (T&ES)
- 10. The applicant shall encourage its employees to use public transportation to travel to and from work. The business shall contact Go Alex at goalex@alexandriava.gov for information on

establishing an employee transportation benefits program. (T&ES)

- 11. The applicant shall provide information about alternative forms of transportation to access the site, including but not limited to printed and electronic business promotional material, posting on the business website, and other similar methods. Contact Go Alex at <a href="mailto:goalex@alexandriava.gov">goalex@alexandriava.gov</a> for more information about available resources. (T&ES)
- 12. Trash and garbage shall be stored inside or in sealed containers that do not allow odors to escape, invasion by animals, or leaking. No trash or debris shall be allowed to accumulate outside of those containers. Outdoor containers shall be maintained to the satisfaction of the Directors of P&Z and T&ES, including replacing damaged lids and repairing/replacing damaged dumpsters. (P&Z) (T&ES)
- 13. The applicant shall control odors, smoke and any other air pollution from operations at the site and prevent them from leaving the property or becoming a nuisance to neighboring properties, as determined by the Department of Transportation & Environmental Services. (T&ES)
- 14. The use must comply with the city's noise ordinance. (T&ES)
- 15. All waste products including but not limited to animal body parts and organic compounds (solvents and cleaners) shall be disposed of in accordance with all local, state and federal ordinances or regulations and not be discharged to the sanitary or storm sewers or onto the ground. (T&ES)
- 16. The effluent from all cleaning and sanitizing activities must drain to the sanitary sewer system with prior approval from AlexRenew or be covered by a VPDES permit for discharge into the storm sewer. (T&ES) (P&Z)
- 17. The Director of Planning and Zoning shall review the special use permit after it has been operational for one year, and shall docket the matter for consideration by the Planning Commission and City Council if (a) there have been documented violations of the permit conditions which were not corrected immediately, constitute repeat violations or which create a direct and immediate adverse zoning impact on the surrounding community; (b) the Director has received a request from any person to docket the permit for review as the result of a complaint that rises to the level of a violation of the permit conditions, or (c) the Director has determined that there are problems with the operation of the use and that new or revised conditions are needed. (P&Z)

<u>Staff Note:</u> In accordance with section 11-506(c) of the zoning ordinance, construction or operation shall be commenced and diligently and substantially pursued within 18 months of the date of granting of a special use permit by City Council or the special use permit shall become void.

STAFF: Tony LaColla, AICP, Division Chief, Land Use Services, Department of Planning

and Zoning;

Ann Horowitz, Principal Planner Chrishaun Smith, CZA, Urban Planner

<u>ATTACHMENT:</u> City Council Memo: 3225 Colvin Street – DC Poultry Market: Additional

Information – Dated March 21, 2019

### IV. CITY DEPARTMENT COMMENTS

Legend: C - code requirement R - recommendation S - suggestion F - finding

## Transportation & Environmental Services:

- R-1 All live poultry for sale shall be stored inside of the building at all times. (T&ES)
- R-2 Supply and live poultry deliveries, loading, and unloading activities shall not occur between the hours of 11 p.m. and 6 a.m. (T&ES)
- R-3 The applicant shall require its employees who drive to use off-street parking. (T&ES)
- R-4 The applicant shall encourage its employees to use public transportation to travel to and from work. The business shall contact Go Alex at goalex@alexandriava.gov for information on establishing an employee transportation benefits program. (T&ES)
- R-5 The applicant shall provide information about alternative forms of transportation to access the site, including but not limited to printed and electronic business promotional material, posting on the business website, and other similar methods. Contact Go Alex at goalex@alexandriava.gov for more information about available resources. (T&ES)
- R-6 Trash and garbage shall be stored inside or in sealed containers that do not allow odors to escape, invasion by animals, or leaking. No trash or debris shall be allowed to accumulate outside of those containers. Outdoor containers shall be maintained to the satisfaction of the Directors of P&Z and T&ES, including replacing damaged lids and repairing/replacing damaged dumpsters. (T&ES)
- R-7 The applicant shall control odors, smoke and any other air pollution from operations at the site and prevent them from leaving the property or becoming a nuisance to neighboring properties, as determined by the Department of Transportation & Environmental Services. (T&ES)
- R-8 The use must comply with the city's noise ordinance. (T&ES)
- R-9 All waste products including but not limited to animal body parts and organic compounds (solvents and cleaners) shall be disposed of in accordance with all local, state and federal ordinances or regulations and not be discharged to the sanitary or storm sewers or onto the ground. (T&ES)
- R-10 The effluent from all cleaning and sanitizing activities must drain to the sanitary sewer system with prior approval from AlexRenew or be covered by a VPDES permit for discharge into the storm sewer. (T&ES)
- C-1. The applicant shall comply with the City of Alexandria's Solid Waste Control, Title 5, Chapter 1, which sets forth the requirements for the recycling of materials (Sec. 5-1-99).

In order to comply with this code requirement, the applicant shall provide a completed Recycling Implementation Plan (RIP) Form within 60 days of City Council approval. Contact the City's Recycling Program Coordinator at (703) 746-4410, or via e-mail at <a href="mailto:commercialrecycling@alexandriava.gov">commercialrecycling@alexandriava.gov</a>, for information about completing this form. (T&ES)

C-2. Section 5-1-42- Collection by Private collectors. (c) Time of collection. Solid waste shall be collected from all premises not serviced by the city at least once each week. No collections may be made between the hours of 11:00 p.m. and 7:00 a.m. (6:00 a.m. from May 1, through September 30) if the collection area is less than 500 feet from a residential area. (T&ES)

## Code Enforcement:

C-1 A building permit, plan review and inspections are required prior to the start of construction.

### Fire:

No comments or concerns

## Health:

- C-1 An Alexandria Health Department Permit is required for all regulated facilities. A permit shall be obtained prior to operation, and is not transferable between one individual, corporation or location to another. Permit application and fee are required.
- C-2 Construction plans shall be submitted to the Health Department located at 4480 King Street and through the Multi-Agency Permit Center. Plans shall be submitted and approved by the Health Department prior to construction. There is a \$200.00 plan review fee payable to the City of Alexandria- fee must be paid separate from any other departmental fees.
- C-3 Construction plans shall comply with Alexandria City Code, Title 11, Chapter 2, The Food Safety Code of the City of Alexandria. Plans shall include a menu of food items to be offered for service at the facility and specification sheets for all equipment used in the facility, including the hot water heater.
- C-4 A Food Protection Manager shall be on-duty during all operating hours.
- C-5 The facility shall comply with the Virginia Indoor Clean Air Act and the Code of Alexandria, Title 11, Chapter 10, Smoking Prohibitions.
- C-6 In many cases, original wooden floors, ceilings and wall structures in historical structures may not be suitable for food service facilities. Wood materials shall be finished in a manner that is smooth, durable, easily-cleanable, and non-absorbent.
- C-7 Facilities engaging in the following processes may be required to submit a HACCP plan

and/or obtain a variance: Smoking as a form of food preservation; curing/drying food; using food additives to render food not potentially-hazardous; vacuum packaging, cookchill, or sous-vide; operating a molluscan shellfish life-support system; sprouting seeds or beans; and fermenting foods.

C-8 The Virginia Department of Agriculture and Consumer Services (VDACS) is the point of contact for the type of establishment proposed. The divisions of Meat & Poultry Services and Veterinary Services, due to the involvement of live animals, can offer further guidance. Please use the following contact information: Meat & Poultry Services (804)786-4569 and Veterinary Services (804)786-2483 or <a href="mailto:vastatevet@vdacs.virginia.gov">vastatevet@vdacs.virginia.gov</a>.

<u>Police Department:</u>
No comments received



## APPLICATION

ACTION-CITY COUNCIL: \_

## SPECIAL USE PERMIT

SPECIAL USE PERMIT # TAX MAP REFERENCE: APPLICANT: Name: THE UNDERSIGNED, hereby applies for a Special Use Permit in accordance with the provisions of Article XI, Section 4-11-500 of the 1992 Zoning Ordinance of the City of Alexandria, Virginia. THE UNDERSIGNED, having obtained permission from the property owner, hereby grants permission to the City of Alexandria staff and Commission Members to visit, inspect, and photograph the building premises, land etc., connected with the application. THE UNDERSIGNED, having obtained permission from the property owner, hereby grants permission to the City of Alexandria to post placard notice on the property for which this application is requested, pursuant to Article IV, Section 4-1404(D)(7) of the 1992 Zoning Ordinance of the City of Alexandria, Virginia. THE UNDERSIGNED, hereby attests that all of the information herein provided and specifically including all surveys, drawings, etc., required to be furnished by the applicant are true, correct and accurate to the best of their knowledge and belief. The applicant is hereby notified that any written materials, drawings or illustrations submitted in support of this application and any specific oral representations made to the Director of Planning and Zoning on this application will be binding on the applicant unless those materials or representations are clearly stated to be nonbinding or illustrative of general plans and intentions, subject to substantial revision, pursuant to Article XI, Section 11-207(A)(10), of the 1992 Zoning Ordinance of the City of Alexandria, Virginia. **ACTION-PLANNING COMMISSION:** 

DATE:

DATE:

SUP #
PROPERTY OWNER'S AUTHORIZATION
As the property owner of 3225 Colvin St, I hereby (Property Address)  grant the applicant authorization to apply for the Tetail Store use as (use)
described in this application.
Name: MEHROAN AVAV Phone 713 -499-491 v  Please Print  Address: 1252-B Rolling Ro Email: Mike yo my Carpetland Car  Signature: Date: 12 (8) 8
1. Floor Plan and Plot Plan. As a part of this application, the applicant is required to submit a floor plan and plot or site plan with the parking layout of the proposed use. The SUP application checklist lists the requirements of the floor and site plans. The Planning Director may waive requirements for plan submission upon receipt of a written request which adequately justifies a waiver.
[ ] Required floor plan and plot/site plan attached.
[ ] Requesting a waiver. See attached written request.
2. The applicant is the (check one):  [x] Owner

State the name, address and percent of ownership of any person or entity owning an interest in the applicant or owner, unless the entity is a corporation or partnership, in which case identify each owner of more than three percent.

Part (a) of the subject property.

MEHRDAD VAVARED DC Poultry Market Corp (Abdulsalam Mused) 3225 Colvin St. Alexandria VA

[ ] Contract Purchaser

[ ]Lessee or

# OWNERSHIP AND DISCLOSURE STATEMENT

Use additional sheets if necessary

1. Applicant. State the name, address and percent of ownership of any person or entity owning an interest in the applicant, unless the entity is a corporation or partnership, in which case identify each owner of more than three percent. The term ownership interest shall include any legal or equitable interest held at the time of the application in the real property which is the subject of the application.

Name	Address	Percent of Ownership
Abdul Salem Muse	1580 E458+	100%
2.	Brooklyn N411234	
3.	,	

2. Property. State the name, address and percent of ownership of any person or entity owning an (address), interest in the property located at unless the entity is a corporation or partnership, in which case identify each owner of more than three percent. The term ownership interest shall include any legal or equitable interest held at the time of the application in the real property which is the subject of the application.

Name	Address	Percent of Ownership
Mehrdad Yak	Rr6353 B RallinaRD	100%
2.	Spring Field VA 22150	<b>(</b> )
3 Abricalsalam Mus	sed 1570 F 45th St.	N/O
1.101.01.01.01.1	Brooklyn N.Y. 11234	(

3. Business or Financial Relationships. Each person or entity indicated above in sections 1 and 2, with an ownership interest in the applicant or in the subject property are require to disclose any business or financial relationship, as defined by Section 11-350 of the Zoning Ordinance, existing at the time of this application, or within the 12-month period prior to the submission of this application with any member of the Alexandria City Council, Planning Commission, Board of Zoning Appeals or either Boards of Architectural Review. All fields must be filled out completely. Do not leave blank. (If there are no relationships please indicated each person or entity and "None" in the corresponding fields).

For a list of current council, commission and board members, as well as the definition of business and financial relationship, click here.

Name of person or entity	Relationship as defined by Section 11-350 of the Zoning Ordinance	Member of the Approving Body (i.e. City Council, Planning Commission, etc.)
1. Mehrded Yavar		none
2 Abdulsalam Mused	, 100	none
3.		

NOTE: Business or financial relationships of the type described in Sec. 11-350 that arise after the filing of this application and before each public hearing must be disclosed prior to the public hearings.

As the applicant or the applicant's authorized agent, I hereby attest to the best of my ability that the information provided above is true and correct.

Signature

SUP#		

If property owner or applicant is being represented by an authorized agent such as an attorney, realtor, or other person for which there is some form of compensation, does this agent or the business in which the agent is employed have a business license to operate in the City of Alexandria, Virginia?

[ ] Yes. Provide proof of current City business license

[ ] No. The agent shall obtain a business license prior to filing application, if required by the City Code.

### **NARRATIVE DESCRIPTION**

**3.** The applicant shall describe below the nature of the request **in detail** so that the Planning Commission and City Council can understand the nature of the operation and the use. The description should fully discuss the nature of the activity. (Attach additional sheets if necessary.)

tu in 1998 in Broklyn inten acess of meat com animals in their rearing right through eaches the consumer. ease.

We Follow the Food and Safety rules and USDA guidelines and the Agriculture Dept. DC Poultry Market corp will be a Full service butcher and Halal Facility there will be USDA Halal meats available for customers to furchase. De poultry market will be ofen to Public Monday through Sunday From 8'00Am - 4:30 pm. additional information, there is a Youtube Video of the Sabalive Poultry Facility where there the entire Halal Process is recorded. of Please see attached business Summary for more details

- Should you have any Further questions please Feel Free to contact me-Abdul Musel Lat 516-666-1748
347-408-5850

Date 12/20/18

Planning and Zoning Department

RE: Saba Live Poultry (DC Poultry Market corf)
3225 Colvin Street, Alexandria, VA

To Whom It May Concern:

Saba Live Poultry was established in 1998 and opened its first facility in 1998 in Brooklyn, NY. Saba Live Poultry is a privately owned and operated company by myself, Abdul Mused. Currently, there are eight locations in the New York Tri-Area one facility in Philadelphia, PA two facilities in Connecticut and two in California. Saba Live Poultry use the *Halal* method of slaughter to process poultry. The question most usually asked about *Halal* concerns the method of slaughter. All meat and poultry we process will be slaughtered strictly in accordance with *Islamic rites*, where one of the most important prerequisites is the humane treatment of any animal intended for human food. Saba Live Poultry believes that the concept of *Halal* involves the whole process of meat production, from the wholesome food fed to the animals in their rearing right through until the meat reaches the consumer.

In order to give our customers, the assurance of the quality of our products, we have independent checks and inspection throughout our whole meat handling processes. We adhere to the State of California, Department of Food and Agriculture, Meat, Poultry, and Egg Safety Branch, especially where the care and slaughter of animals are concerned. The slaughtering rules for *Halal*, which are based on Islamic teachings, ethics and jurisprudence, are strictly followed. Saba Live Poultry is a slaughter-to-order facility that expects to process 350 to 420 live chickens weekly. The customers view every step of the process, as presentation of the process is essential. Below are the steps used by Saba Live Poultry in processing the *Halal* meats and poultry.

## **Delivery**

- Daily between 6:30 8:00 AM
- Live chickens from the Watkins Poultry Company
- Chicken are delivered in coups and then transferred into stainless steel cages in view for the customers

## Identification

- A customer identifies a chicken they would like to purchase
- Chicken's leg is identified with a number that is attached to a wire. Half of the ticket goes to the customer, the other half is attached to the chicken leg
- A chicken is weighed by hanging scale for pricing before being transferred to the slaughter room. In accordance with Halal tradition, slaughters are conducted out of sight of the other animals

## Slaughter Process/Room

- Prayers *Halal* (in the name of god)
- The chicken's throat is slit. Just as fast, it's transferred to a tank designed to collect the blood. The chicken's movement is limited, making it less likely to hurt itself during spasms. The chicken bleeds for one minute or until the chicken is dead.
- It's then transferred to a hot water bath to ease plucking. The chicken is in the hot water for about a minute.
- Next, the chicken is placed in a giant drum with paddles that carry the chicken in a circle that is removing the feathers. The machine looks a lot like a clothes dryer outfitted with rubber fingers, whips the carcasses around at a high speed.

• After plucking, birds are transferred to a separate cleaning room.

## **Cleaning Room**

- Internal organs are removed quickly and delicately.
- The organs are put into a lined drum (collector)
- Chicken is then moved to the chilling tank of water and ice for approximately one minute
- After the organs have been thoroughly cleaned the chicken is moved to the butchering table

## **Butchering Table**

- Once on the butchering table the customer decides how they would like to have their chicken cut.
- Chickens are then bagged and delivered to the customer.

## Waste/Garbage Disposal

- All biodegradable materials are stored in the walk in cooler in designated sections to prevent odor and contamination.
- Feathers and workers paper towels are put into large garbage bags (that are sealed) and stored in a walk in cooler in the designated area labeled "inedible garbage."
- The drums housing the internal organs are sealed then stored in the walk in cooler in the designated area labeled "fat, bones, & organs."
- Blood goes into the walk in cooler, stored in sealed, five-gallon clear packets.
- All waste is picked up daily by Darling International, Inc

## Cleaning/Sanitizing of the Facility

- The Saba Live Poultry facility is clean and sanitized daily.
- Cleaning of all of the equipment is completed with an approved detergent.
- All equipment, utensils are sanitized.
- In the mornings all equipment is sanitized again prior to opening for business.

## Workers

- Workers wear uniforms that identify which role they play in the process of preparing *Halal* chicken
- Workers are not allowed to go from one section of the process without changing into the appropriate apron and proper sanitization.

Saba Live Poultry will be a full service butcher and Halal facility. There will be USDA Halal meats available for customers to purchase. Saba Live Poultry will be open to the public Monday through Saturday, from 8:00 AM – 4:00 PM. For additional information, there is a YouTube Video of the Brooklyn Saba Live Poultry facility, where the entire Halal process is recorded at http://www.youtube.com/watch?v=89tnJquFXFY&feature=youtube gdata player.

Should you have any further questions please feel free to contact Abdul Muse at 347-408-5850.

Thank you.

Abdul Mused, Owner Saba Live Poultry 1580 E 45<sup>th</sup> Street Brooklyn, NY 11234

## **USE CHARACTERISTICS**

4.		proposed special use permit request is for (check one):
	A a	new use requiring a special use permit,
		expansion or change to an existing use without a special use permit, expansion or change to an existing use with a special use permit,
		her. Please describe:
5.	Pleas	e describe the capacity of the proposed use:
	Α.	How many patrons, clients, pupils and other such users do you expect?
		Specify time period (i.e., day, hour, or shift).  30-50 Clients between 9000Am - 4:30 Pm
	B.	How many employees, staff and other personnel do you expect?
	Δ.	Specify time period (i.e., day, hour, or shift).
		3-5 employees we ofen From 8Am- 4:30 fm Monday - Sunday
ř		
6.	Pleas	e describe the proposed hours and days of operation of the proposed use:
	Day:	Hours:
	1	Les Company Air am
	MI	may - Sunday 8:0014m - 6:30 pm
		6.30pm
	-	
7.	Pleas	e describe any potential noise emanating from the proposed use.
••	1 1000	accorded any perchalantering and an and proposed acco.
	Α.	Describe the noise levels anticipated from all mechanical equipment and patrons.
		There is no noise that will
		go out of the building.
	B.	How will the noise be controlled?
		most of the process done by hand.
		2001 8000

8.	Desc	ribe any potential odors emanating from the proposed use and plans to control them:
	لط	e clean and senitize the
	P	oce everyday before working and
	aF	ter working - and all Gartage Kept in a cooller
9.	Pleas	se provide information regarding trash and litter generated by the use.
	A.	What type of trash and garbage will be generated by the use? (i.e. office paper, food wrappers)  Meat and Fat
	В.	How much trash and garbage will be generated by the use? (i.e. # of bags or pounds per day or per week)  Per d  Pe
	C.	How often will trash be collected?
		every other day
	D.	How will you prevent littering on the property, streets and nearby properties?

10.

the property?

[ ] Yes.

M No.

If yes, provide the name, monthly quantity, and specific disposal method below:

SUP#

Will any hazardous materials, as defined by the state or federal government, be handled, stored, or generated on

						SUP #		- ]
11.		any organic com led, stored, or g	-	ample paint, ink, e property?	lacquer thinn	er, or cleaning	or degreasing so	olvent, be
	[ ] Y	es.	No.					
	If yes	, provide the na	me, monthly q	uantity, and spec	cific disposal r	nethod below:		
	_							-
								-
								-
2.	What	methods are pr	oposed to ens	ure the safety of	nearby reside	ents, employees	and patrons?	
	W	e Fo	How	+Ine F			Elyn	ules
	Pos	r US	D19 an	1 agri	Cultu	re De	ft and	
	Lul	e get	inspe	ction o	every	week.		-
ALC	ОНОІ	L SALES			,			
3.								
	A.	Will the prop	osed use inclu	de the sale of bee	er, wine, or m	ixed drinks?		
		[] Yes	No No					
		•		opplicable) and po off-premises sale	-	nol sales below,	including if the	ABC license will

## PARKING AND ACCESS REQUIREMENTS

	Standard spaces
	Compact spaces
	Handicapped accessible spaces.
	Other.
A.36	Planning and Zoning Staff Only uired number of spaces for use per Zoning Ordinance Section 8-200A s the application meet the requirement?
Doc	[]Yes []No
В.	Where is required parking located? (check one)
B.	Where is required parking located? (check one)  On-site
В.	
В.	on-site [ ] off-site
В.	M on-site
В.	on-site [ ] off-site
	on-site [ ] off-site  If the required parking will be located off-site, where will it be located?
E NO	If the required parking will be located off-site, where will it be located?  TE: Pursuant to Section 8-200 (C) of the Zoning Ordinance, commercial and industrial uses may prove this 500 feet of the proposed use, provided that the off-site parking is located on land zoned for com
E NO	If the required parking will be located off-site, where will it be located?  TE: Pursuant to Section 8-200 (C) of the Zoning Ordinance, commercial and industrial uses may provide that the off-site parking is located on land zoned for comuses. All other uses must provide parking on-site, except that off-street parking may be provided with
E NO	If the required parking will be located off-site, where will it be located?  TE: Pursuant to Section 8-200 (C) of the Zoning Ordinance, commercial and industrial uses may prove this 500 feet of the proposed use, provided that the off-site parking is located on land zoned for com
E NO king v strial u	If the required parking will be located off-site, where will it be located?  TE: Pursuant to Section 8-200 (C) of the Zoning Ordinance, commercial and industrial uses may proviously thin 500 feet of the proposed use, provided that the off-site parking is located on land zoned for compuses. All other uses must provide parking on-site, except that off-street parking may be provided with a special use permit.  If a reduction in the required parking is requested, pursuant to Section 8-100 (A) (4) or (5) of the
E NO	If the required parking will be located off-site, where will it be located?  TE: Pursuant to Section 8-200 (C) of the Zoning Ordinance, commercial and industrial uses may provide that the off-site parking is located on land zoned for comuses. All other uses must provide parking on-site, except that off-street parking may be provided with
E NO king v strial u	If the required parking will be located off-site, where will it be located?  TE: Pursuant to Section 8-200 (C) of the Zoning Ordinance, commercial and industrial uses may proviously thin 500 feet of the proposed use, provided that the off-site parking is located on land zoned for compuses. All other uses must provide parking on-site, except that off-street parking may be provided with a special use permit.  If a reduction in the required parking is requested, pursuant to Section 8-100 (A) (4) or (5) of the
E NO king v strial u he us C.	If the required parking will be located off-site, where will it be located?  TE: Pursuant to Section 8-200 (C) of the Zoning Ordinance, commercial and industrial uses may provide thin 500 feet of the proposed use, provided that the off-site parking is located on land zoned for comuses. All other uses must provide parking on-site, except that off-street parking may be provided with a special use permit.  If a reduction in the required parking is requested, pursuant to Section 8-100 (A) (4) or (5) of the Ordinance, complete the PARKING REDUCTION SUPPLEMENTAL APPLICATION.
E NO king v strial u he us C.	If the required parking will be located off-site, where will it be located?  TE: Pursuant to Section 8-200 (C) of the Zoning Ordinance, commercial and industrial uses may provithin 500 feet of the proposed use, provided that the off-site parking is located on land zoned for conuses. All other uses must provide parking on-site, except that off-street parking may be provided with a special use permit.  If a reduction in the required parking is requested, pursuant to Section 8-100 (A) (4) or (5) of the Ordinance, complete the PARKING REDUCTION SUPPLEMENTAL APPLICATION.  [ ] Parking reduction requested; see attached supplemental form

Required number of loading spaces for use per Zoning Ordinance Section 8-200

[]Yes []No

Does the application meet the requirement?

	B.	Where are off-street loading facilities located?
		The Property have localingdock
	C.	During what hours of the day do you expect loading/unloading operations to occur?
		Between 6Am-10100Am
	D.	How frequently are loading/unloading operations expected to occur, per day or per week, as appropriate?
		About 3 Times aweek
16.		et access to the subject property adequate or are any street improvements, such as a new turning lane, ary to minimize impacts on traffic flow?
	34	reet access to the property is adequate
0	and.	the street improvements and turning lane
SITE	CHAR	of necessary to minimize the traffic Flow
17.	Will the	proposed uses be located in an existing building? Yes [] No
	Do you	propose to construct an addition to the building? [] Yes [] No
	How lar	ge will the addition be? square feet.
18.	What w	ill the total area occupied by the proposed use be?
	520	sq. ft. (existing) + sq. ft. (addition if any) = 5200 sq. ft. (total)
19.	The pro	posed use is located in: (check one)
	[]asta	and alone building
	[ ] a ho	use located in a residential zone
	<b>≱</b> a wa	ırehouse
	[ ] a sh	opping center. Please provide name of the center:
	[ ] an of	ffice building. Please provide name of the building:

SUP#\_

**End of Application** 

[ ] other. Please describe:\_

#### **LEGAL DESCRIPTIONS**

LOT \$1.04-01-01-01, CAMERON PARK, BY ACCORDANCE WITH THE PLAT OF KENNETH M. WHITE, A CERTRED LAND SLRWEYOR, DATED OCTOBER 28, 1884, AND RECORDER IN DEED BOOK 1139 AT PAGE 1077, AMENG THE LAND RECORDS OF THE CITY OF ALEXANDRIA, VARGANA.

#### 20 SOUTH QUAKER LANE

LOTS 84, 65, 66 AND 97 OF THE SUBDIMISION OF CAMERION PARK, AS THE SAME IS DULY DEDICATED, PLATTED, AND RECORDED IN DEED 600K U=9, PAGE 128 OF THE PARFAK COUNTY, WRIGINAL, LAND RECORDS, AND NOW WITHIN THE LIMITS OF THE OTY OF ALEXANDRIA, WRIGINA.

LESS AND EXCEPT THAT PORTION HERETOFORE CONVEYED TO THE CITY OF ALEXANDRIA, VIRGINIA BY DEED RECORDED IN DEED BOOK 671 AT PAGE 362 OF THE CITY OF ALEXANDRIA, VIRGINIA, LAND RECORDS.

LOTS FIVE (5) AND SIX (8) AND SEVEN (7) OF THE SUBDIVISION OF CAMERON PARK, AS THE SAME IS DULY DEDICATED, PRATTED, AND RECORDED IN DEED BOOK U-8, PAGE 13G OF THE FARKAY COUNTY, WERRAM, LAND RECORDS, AND NOW WITHIN THE LINITS OF THE CITY OF ALEXANDRIA, VIRGINIA.

#### 30 SOUTH QUAKER LANE

LOTS CHE (1), TWO (2), THREE (3) AND FOUR (4) OF THE SUBDIVISION OF CARREND PARK, AS THE SAME IS DULY DEDICATED, PLATTED, AND RECORDED IN DEED BOOK U-19, PAGE 128 OF THE FAMPIAX COUNTY, WIRGINA, LAND RECORDS, AND NOW WITHIN THE LIMITS OF THE CITY OF ALEXANDRIA, VIRGINIA.

LESS AND EXCEPT THAT PORTION HERETOFORE CONVEYED TO THE CITY OF ALEXANDRIA, VIRGAILA BY DEED RECORDED IN DEED BOOK 670 AT PAGE 455 OF THE CITY OF ALEXANDRIA, VIRGINAL, LAND RECORDS

#### 3225 COLVIN STREET

LOTS FIFTY-HINE (58) AND SIXTY (60) OF THE SUBDIVISION OF CAMERON PARK, AS THE SAME IS DULY DEDICATED, PLATTED, AND RECORDED IN DEED BOOK U-9, PAGE 123 OF THE FARRAX COLINITY, VIRGINAL LAND RECORDS, AND NOW WITHIN THE LIMITS OF THE CITY OF ALEXAMORIA, MIGRIAN.

LESS AND EXCEPT THAT PORTION HERETOFORE CONVEYED TO THE CITY OF ALEXANDRIA, VIRGINIA BY DEED RECORDED IN DEED BOOK 671 AT PAGE 382 OF THE CITY OF ALEXANDRIA, VIRGINIA, LAND RECORDS.

#### 3235 COLVIN STREET

LOTS SIXTY-ONE (B1) AND SIXTY-TWO (B2) AND SIXTY-THREE (B3) OF THE SUBDIVISION OF CAMERON PARK. AS THE SAME IS DULY DEDICATED, PLATTED, AND RECORDED IN DEED BOOK U-P, PAGE 728 OF THE FARFAC COUNTY, WEIGHAL LAND RECORDS, AND HOW WITHIN THE LIMITS OF THE CITY OF ALEXANDRIA, VARGINIA.

LESS AND EXCEPT THAT PORTION HERETOFORE CONVEYED TO THE CITY OF ALEXANDRIA, WRIGINIA BY DEED RECORDED IN DEED BOOK 571 AT PAGE 382 OF THE CITY OF ALEXANDRIA, WRIGINIA, LAND RECORDS

#### 3230 & 3234 COLVIN STREET

LOTS SEVENTY-SEVEN (77) AND SEVENTY-DIGHT (78) OF THE SUBDIMISION OF CAMERON PARK, AS THE SAME IS DULY DEDICATED, PLATTED, AND RECORDED IN DEED BOOK LA-9, PACE 128 OF THE FAMERAY COUNTY, VERGINA, LAND RECORDS, AND NOW WITHIN THE LIMITS OF THE CITY OF ALEXANDRAN, VERGINA,

LESS AND EXCEPT THAT PORTION HERETOFORE CONVEYED TO THE CITY OF ALEXANDRIA, VIRGINIA BY DEED RECORDED IN DIED BOOK 694 AT PAGE 406 OF THE CITY OF ALEXANDRIA, VIRGINIA, LAND RECORDS.

#### 3240 COLVIN STREET

LOTS SEVENTY-FIVE (75) AND SEVENTY-SIX (76) OF THE SUBDIVISION OF CAMERON PARK, AS THE SAME IS DULY DEDIGATED, PLATTED, AND RECORDED IN DEED BOOK U-9, PAGE 128 OF THE FAMFAX COUNTY, WARDING, LAND RECORDS, AND NOW WITHIN THE LIMITS OF THE CITY OF ALEXANDER, WARDING, WARDING.

LESS AND EXCEPT THAT PORTION HERETOFORE CONVEYED TO THE CITY OF ALEXANDRIA, WRENIA, BY DEED RECORDED IN DEED BOOK 707 AT PAGE 803 OF THE CITY OF ALEXANDRIA, WRENIAL, LAND RECORDS.

### PROPERTY INFORMATION

STREET ADDRESS	TAX MAP NUNBER	ZONING	LEGAL DESCRIPTION	OWNER
3230 DUKE STREET	061.03-01-08	CG-COMMERCIAL GENERAL	LOT 61.04-01-01-01 RESUB. LOTS 16, 17 & 18 CAMERON PARK	DWYER FAMILY ASSOCIATES, L.P. DB. 1564, PG. 1046 DWYER ASSOCIATES, R.L.L.P. BY NAME CHANGE © INST. NO. 080006969
20 S. QUAKER LANE	061.03-01-11	I-INDUSTRIAL & CG-COMMERCIAL GENERAL	LOTS 64,85,66,67,5,5 & 7 CAMERON PARK	DWYER FAMILY ASSOCIATES, L.P. DB. 1531, PG. 467 DWYER ASSOCIATES, R.L.L.L.P. BY NAME CHANGE @ INST. NO. 060006985
30 S. QUAKER LANE	061.03-01-12	1-INDUSTRIAL	LOTS 1.2,3 & 4 CAMERON PARK	DWYER FAMILY ASSOCIATES, L.P. DB. 1531, PG. 465 DWYER ASSOCIATES, R.L.LLP. BY NAME CHANCE @ INST. NO. 080006969
3225 COLVIN STREET	061,03=01~15	I-INDUSTRIAL	LOTS 59 & 80 CAMERON PARK	THE R & M FAMILY LIMITED PARTNERSHIP 08, 1526, PQ, 1639 R & MD ASSOCIATES, R.L.L.L.P. BY NAME CHANGE 0 INST. NO. 06000596
3235 COLVIN STREET	061.03-01-14	I-INDUSTRIAL	LOTS 81,82 & 63 CAMERON PARK	THE R & M FAMILY UNITED PARTNERSHIP DB. 1528, PG. 1633 R & MD ASSOCIATES, R.L.L.P. BY NAME CHANGE $\theta$ INST. NO. 06000588
	061.03-01-23 081.03-01-22	I-INDUSTRIAL I-INDUSTRIAL	LOT 78 CAMERON PARK LOT 77 CAMERON PARK	THE R & M FAMILY LIMITED PARTNERSHIP DB. 1526, PG. 1835 R & MD ASSOCIATES, R.L.L.L.P. BY NAME CHANGE @ INST. NO. 0800089
3240 COLVIN STREET	Q81.03-01-21	I-INDUSTRIAL	LOYS 75 & 76 CAMERON PARK	THE R & M FAMILY LIMITED PARTNERSHIP DB. 1526, PG. 1637 R & MD ASSOCIATES, RLLLP, BY NAME CHANCE & INST. NO. 06000698

#### **EASEMENT NOTES**

#### 3230 DUKE STREET

PURSUANT TO REPORT OF TITLE LANDAMERICA #2654206:

COVENANTS AND RESTRICTIONS CONTAINED IN DEED RECORDED IN DEED BOOK H-14 AT PAGE 577 (FAIRFAX COUNTY LAND RECORDS) DO NOT AFFECT THIS PROPERTY, COVENANTS AND RESTRICTIONS AS MAY BE APPLICABLE TO THE SUBJECT PROPERTY ARE CONTAINED IN DEED OF DEDICATION RECORDED IN DEED BOOK U-9 AT PRACE 128 (FARFAX COUNTY LAND RECORDS).

EASEMENT CONVEYED TO THE CITY OF ALEXANDRIA IN DEED BOOK 612 AT PAGE 611 AFFECTS THE SUBJECT PROPERTY AS SHOWN HEREON.

EASEMENT CONVEYED IN DEED BOOK 679 AT PAGE 684 AFFECTS THE SUBJECT PROPERTY AS SHOWN HEREON

NO EASEMENTS APPLICABLE TO THE SUBJECT PROPERTY ARE ESTABLISHED BY PLAT ATTACHED TO DEED DY PEDICATION RECORDED IN DEED BOOK U-9 AT PAGE 128 (FAIRFAX COUNTY LAND RECORDS).

EASEMENTS APPUCABLE TO THE SUBJECT PROPERTY AS SHOWN ON PLAT ATTACHED TO DEED OF RESUBDIVISION RECORDED IN DEED BOOK 1139 AT PAGE 1077 ARE SHOWN HEREON,

CONVEYANCES OF LAND TO THE COMMONWEALTH OF WIRDMAN BY DEED RECORDED IN DEED BOOK 451 AT A PAGE 483 (MARPIAK COUNTY LAND RECORDED AND DY CETTERCATE RECORDED IN DEED BOOK 1116 AT PAGE 483 (MARPIAK COUNTY LAND RECORDED AND DY CETTERCATE RECORDED IN DEED BOOK 1106 AT PAGE 1613 AS CONVENIENCE OF ORDER 1615 AS CONVENIENCE 1615 AS CONVENIENCE AND THE AREAS CONVETTO ARE OUTSIDE OF THE CONVETANCES AND THE AREAS CONVETTO ARE OUTSIDE OF THE CONVETANCES AND THE AREAS CONVETTO ARE OUTSIDE OF THE LOT. REASONITS ESTREAMEND BY THE CREEKS AND THE AREAS CONVETTO ARE OUTSIDE.

DRAMAGE EASEMENT ESTABUSHED BY CERTIFICATE RECORDED IN DEED BOOK 1118 AT PAGE 894 AS AMENAED BY CERTIFICATE RECORDED IN DEED BOOK 1134 AT PAGE 1893 AS CONFIRMED BY ORDER RECORDED IN DEED BOOK 1134 AT PAGE 1893 AS CONFIRMED BY ORDER RECORDED IN DEED BOOK 1056 AT PAGE 1494 AFFECTS THE SUBJECT PROPERTY AS SHOWN HEREON.

EASEMENT ESTABLISHED BY CERTIFICATE RECORDED IN DEED BOOK 1134 AT PAGE 1884 AFFECTS THE

EASEMENT ESTABLISHED BY AGREEMENT RECORDED IN DEED BOOK 1138 AT PAGE 1550 IS NOT LOCATED ON

CONVEYANCE OF LAND AND EASEMENT AS SET FORTH IN DEED RECORDED IN DEED BOOK 671 AT PAGE 382 DO NOT AFFECT THE SUBJECT PROPERTY.

#### 20 SOUTH QUAKER LANE

#### PURSUANT TO REPORT OF TITLE LANDAMERICA #2654209

COURD MATE AND RESTRICTIONS CONTAINED. IN SEEDS RECORDED IN DEED BOOK U--13 AT PAGE S.12 (PARFLY, COURTY LAND RECORDES) DO NOT AFFECT THIS PROPERTY, CONCANDERS AND RESTRICTIONS AND MATE THE PROPERTY, CONCANDER AND RESTRICTIONS AND MATE PAGE APPLICABLE, TO THE SUBJECT PROPERTY AND CONTAINED IN 18EED OF DEDICATION RECORDED IN DEED BOOK U--9 AT PAGE 128 (PARFAYA COURTY LAND RECORDES). AND IN ORDER SECONDED IN DEED BOOK U--9, PAGE 54 AND DEED BOOK U--9, PAGE 54 AND DEED BOOK U--9, PAGE 54 AND DEED BOOK U--9 AT PAGE 11 (AU). AND/OF ATMENT ACCORDED TO THE RECORDES).

EASEMENT GRANTED TO THE CITY OF ALEXANDRIA RECORDED IN DEED BOOK 721 AT PAGE 529 AFFECTS THE SUBJECT PROPERTY AS SHOWN HEREON.

EASEMENT GRANTED TO THE CITY OF ALEXANDRIA RECORDED IN DEED BOOK 671 AT PAGE 382 AFFECTS THE SUBJECT PROPERTY AS SHOWN HEREON.

EASEMENT ESTABLISHED BY AGREEMENT RECORDED IN DEED BOOK 1138 AT PAGE 1850 IS NOT LOCATED ON

INSTRUMENT RECORDED IN DEED BOOK 1118 AT PAGE 884 DOES NOT AFFECT THE SUBJECT-PROPERTY.

EASEMENT GRANTED TO VEPCO RECORDED IN DEED BOOK 431 AT PAGE 91 IS NOT LOCATED ON THE SUBJECT PROPERTY.

BUILDING RESTRICTION LINE PER PLAT OF SUBDIVISION RECORDED WITH DEED IN DEED BOOK U-9 AT PAGE 128 (FAIRFAX COUNTY LAND RECORDS) AFFECTS THE SUBJECT PROPERTY AS SHOWN HEREON.

#### 30 SOUTH QUAKER LANE

#### PURSUANT TO REPORT OF TITLE LANDAMERICA #2854213:

COVENANTS AND RESTRICTIONS CONTAINED IN DEEDS RECORDED IN DEED BOOK H-14 AT PAGE 527 (FAMEAX COUNTY LAND RECORDS) DO NOT AFFECT HES PROPERTY. CONTENTING AND RESTRICTIONS AS MAY BE APPLICABLE TO THE SUBJECT PROPERTY ARE CONTANIED IN OLDER DE PEDICATION RECORDS TO BE BOOK U-9 AT PACE 128 (FAMEAX COUNTY LAND RECORDS) AND IN DECDE RECORDED IN DEED BOOK 0-13, PACE 524 AND DECED BOOK 0-1, PAGE 479 (FAMEAX COUNTY LAND RECORDS)

CONVEYANCE TO THE COMMONWEALTH OF VIRGINIA BY DEED RECORDED IN DEED BOOK 451 AT PAGE 483 (FARFAX COUNTY LAND RECORDS) DOES NOT AFFECT THE SUBJECT PROPERTY

EASEMENT GRANTED TO THE CITY OF ALEXANDRIA RECORDED IN DEED BOOK 671 AT PAGE 382 IS NOT LOCATED ON THE SUBJECT PROPERTY,

EASEMENT GRANTED TO THE CITY OF ALEXANDRIA RECORDED IN DEED BOOK 670 AT PAGE 455 AFFECTS THE SUBJECT PROPERTY AS SHOWN HEREOM. BUILDING RESTRICTION LINE PER PLAT OF SUBDIVISION RECORDED WITH DEED IN CEED BOOK U-9 AT PAGE 128 (FARFAX COUNTY LAND RECORDS) AFFECTS THE SUBJECT PROPERTY AS SHOWN HEREON.

EASEMENT ESTABLISHED BY AGREEMENT RECORDED IN DEED BOOK 1138 AT PAGE 1550 IS NOT LOCATED ON THE SUBJECT PROPERTY.

INSTRUMENT RECORDED IN DEED BOOK 1119 AT PAGE 894 DOES NOT AFFECT THE STRUCT PROGRAM

#### **EASEMENT NOTES**

#### 3235 COLVIN STREET

### PURSUANT TO REPORT OF TITLE LANDAMERICA #2654218.

COVERANTS AND RESTRICTIONS AS MAY BE APPLICABLE TO THE SUBJECT PROPERTY ARE CONTAINED IN DEED BOOK H-14 AT PAGE 577 (FAIRFAX COUNTY LAND RECORDS).

CONVEYANCE TO THE COMMONWEALTH OF VIRGINIA BY DEED RECORDED IN DEED BOOK 451 AT PAGE 483 (FAIRFAX COUNTY LAND RECORDS) DOES NOT AFFECT THE SUBJECT PROPERT

EASEMENT GRANTED TO THE CITY OF ALEXANDRIA RECORDED IN DEED BOOK 612 AT PAGE 611 AFFECTS. THE SUBJECT PROPERTY AS SHOWN HEREON.

EASEMENT GRANTED TO THE CITY OF ALEXANDRIA RECORDED IN DEED BOOK 671 AT PAGE 382 AFFECTS THE SUBJECT PROPERTY AS SHOWN HEREON.

BUILDING RESTRICTION LINE PER PLAT OF SUBDIVISION RECORDED WITH DEED IN DEED BOOK U-9 AT PAGE 126 (FAIRFAX COUNTY LAND RECORDS) AFFECTS THE SUBJECT PROPERTY AS SHOWN HEREON.

EASEMENT ESTABLISHED BY AGREEMENT RECORDED IN DEED BOOK 1138 AT PAGE 1550 IS NOT LOCATED ON THE SUBJECT PROPERTY.

INSTRUMENT RECORDED IN DEED BOOK 1119 AT PAGE 894 DOES NOT AFFECT THE SUBJECT PROPERTY. 3225 COLVIN STREET

#### PURSUANT TO REPORT OF TITLE LANDAMERICA #2654214;

COVENANTS AND RESTRICTIONS AS MAY BE APPLICABLE TO THE SUBJECT PROPERTY ARE CONTAINED IN DEED OF DIDDICATION RECORDED IN BEDS BOCK 11-9 AT PAGE 128 (FAIRFAX COUNTY LAND RECORDS) AND MID DEED RECORDED IN CIDE DOOM H-14, PAGE 577 (FAIRFAX COUNTY LAND RECORDS).

CONVEYANCE TO THE COMMONWEALTH OF VARGINIA BY DEED RECORDED IN DEED BOOK 451 AT PAGE 483 (FAIRFAX COUNTY LAND RECORDS) DOES NOT AFFECT THE SUBJECT PROPERTY.

EASEMENT GRANTED TO THE CITY OF ALEXANDRIA RECORDED IN DEED BOOK 671 AT PAGE 382 AFFECTS THE SUBJECT PROPERTY AS SHOWN HEREON.

BUILDING RESTRICTION LINE PER PLAT OF SUBCIVISION RECORDED WITH DEED IN DEED BOOK U-9 AT PAGE 128 (FAIRFAX COUNTY LAND RECORDS) AFFECTS THE SUBJECT PROPERTY AS SHOWN HEREON.

EASEMENT ESTABLISHED BY AGREEMENT RECORDED IN DEED BOOK 1138 AT PAGE 1550 IS NOT LOCATED ON THE SUBJECT PROPERTY.

DISTRUMENT RECORDED IN DEED BOOK 1119 AT PAGE 884 DOES NOT AFFECT THE SUBJECT PROPERTY.

#### 3230 & 3234 COLVIN STREET

COVENANTS AND RESTRICTIONS AS MAY BE APPLICABLE TO THE SUBJECT PROPERTY ARE CONTAINED IN DEED OF DEDICATION RECORDED IN DEED BOOK U-9 AT PAGE 128 (FAIRFAX COUNTY LAND RECORDS).

BUILDING RESTRICTION LINE PER PLAT OF SUBDIVISION RECORDED WITH DEED IN DEED BOOK U-8 AT PAGE 128 (FAIRFAX COUNTY LAND RECORDS) AFFECTS THE SUBJECT PROPERTY AS SHOWN HEREON. CONVEYANCE TO THE COMMONWEALTH OF VIRGINIA BY DEED RECORDED IN DEED BOOK 451 AT PAGE 483 (FARFAX COUNTY LAND RECORDS) DOES NOT AFFECT THE SUBJECT PROPERTY.

EASEMENT GRANTED TO THE CITY OF ALEXANDRIA RECORDED IN DEED BOOK 671 AT PAGE 382 IS NOT LOCATED ON THE SUBJECT PROPERTY.

EASEMENT GRANTED TO THE CITY OF ALEXANDRIA RECORDED IN DEED BOOK 894 AT PAGE 406 AFFECTS THE SUBJECT PROPERTY AS SHOWN HEREON.

EASEMENT ESTABLISHED BY AGREEMENT RECORDED IN DEED BOOK 1138 AT PAGE 1550 IS NOT LOCATED ON THE SUBJECT PROPERTY.

INSTRUMENT RECORDED IN DEED BOOK 1119 AT PAGE 884 DOES NOT AFFECT THE SUBJECT PROPERTY.

#### 3240 CLOVIN STREET

### PURSUANT TO REPORT OF TITLE LANDAMERICA #2654224;

COMENIANTS AND RESTRICTIONS CONTAINED IN DEEDS RECORDED IN DEED BOOK H-14 AT PAGE 577 (FAMERA COUNTY LAND RECORDS) DO NOT AFFECT THIS PROPERTY. CONSMAYS AND RESTRICTIONS AND AT REAL PAGE 18 (FAMERA) COUNTY LAND RECORDS). AND IN DEED RECORDS IN COUNTY LAND RECORDS AND IN DEED PAGE 18 PAGE 18 (FAMERA) COUNTY LAND RECORDS).

BUILDING RESTRICTION LINE PER PLAT-OF SUBDIVISION RECORDED WITH DEED IN DEED BOOK U-9 AT PAGE 128 (FARFAK COUNTY LAND RECORDS) AFFECTS THE SUBJECT PROPERTY AS SHOWN HEREON. CONVEYANCE TO THE COMMONWEALTH OF VIRGINIA BY DEED RECORDED IN DEED BOOK 451 AT PAGE 483 (FAIRFAX COUNTY LAND RECORDS) DOES NOT AFFECT THE SUBJECT PROPERTY.

EASEMENT GRANTED TO THE CITY OF ALEXANDRIA RECORDED IN DEED BOOK 707 AT PAGE 603 AFFECTS THE SUBJECT PROPERTY AS SHOWN HEREON.

EASEMENT GRANTED TO THE CITY OF ALEXANDRIA RECORDED IN DEED BOOK 871 AT PAGE 382 IS NOT LOCATED ON THE SUBJECT PROPERTY.

EASEMENT ESTABLISHED BY AGREEMENT RECORDED IN DEED BOOK 1138 AT PAGE 1550 IS NOT LOCATED ON THE SUBJECT PROPERTY.

INSTRUMENT RECORDED IN DEED BOOK 1119 AT PAGE 884 DOES NOT AFFECT THE SUBJECT PROPERTY.



DUKE STREET

ATE JE

#### **GENERAL NOTES**

- DEED BOOK AND PAGE NUMBERS SHOWN HEREON REFER TO THE LAND RECORDS OF THE CITY OF ALEXANDRIA VIRGINIA, UNLESS NOTED.
- 2. THE TERMS "ON" AND "OFF" AS USED HEREON MEAN THE OBJECT INDICATED IS ON (WITHIN THE PROPERTY LINES)
  OR OFF (OUTSIDE THE PROPERTY LINES) OF THE SUBJECT
  PROPERTY BY THE DISTANCE INDICATED.
- THIS PROPERTY IS LOCATED IN ZONE X (NOT A FLOOD AREA) INSURANCE RATE MAP COMMUNITY PANEL NUMBER 515519 DDC EFFECTIVE DATE OF MAY 15, 1991.
- 4. THIS PROPERTY IS SERVED BY PUBLIC WATER AND SEWER.
- THERE IS NO DESERVABLE EVIDENCE OF CEMETERIES OR BURIAL GROUNDS ON THIS PROPERTY.

#### SURVEYORS CERTIFICATE

TO : ALL PARTIES HAVING FINANCIAL INTEREST IN THE PREMISE SU LANDAMERICA LAWYERS TITLE AND THEIR SUCCESSORS AND ASSIGN

THIS IS TO CERTIFY THAY THIS MAP OR PLAT AND THE SURVEY ON BASED WARE MADE IN ACCORDANCE WITH "MEMBLIM STANDARD BET OF CONTRIBUTED BY THE ALTA AND MESS IN 2005, AND INCLUDES TEXTS ADOPTED BY THE ALTA AND MESS IN 2005, AND INCLUDES TEXTS ADOPTED BY THE ALTA AND MESS IN 2005, AND INCLUDES TEXTS ADOPTED BY THE ALTA AND MESS AND ADOPTED BY THE ALTA AND MESS AND ADOPTED BY THE ALTA AND AND ADOPTED BY THE ALTA AND ADOPTED BY AND ADDRESSOR ADOPTED BY ALTA IN ALTO PROFESSIONAL OPINION, AND ALMOST RUST TO COMMON ALTO THE ALTA IN ALTO PROFESSIONAL OPINION, AS A LAND SURVEY OR SECTION ACCURACY SURVEY DOES NOT EXCEPT DIFFER AND THE ACCURACY SURVEY DOES NOT EXCEPT DIFFER AND THE MESS AND THE ACCURACY SURVEY DIFFER AND THE ALTO PROFESSIONAL OPINION, AS A LAND SURVEY OR SECTION ACCURACY SURVEY DOES NOT AND THE ALTO PROFESSIONAL OPINION, AS A LAND SURVEY OR SECTION ACCURACY SURVEY DOES NOT AND THE ALTO PROFESSIONAL OPINION, AS A LAND SURVEY OR SECTION ACCURACY SURVEY DOES NOT AND THE ALTO PROFESSIONAL OPINION, AS A LAND SURVEY OR SECTION ACCURACY SURVEY DESCRIPTION AND THE ACCURACY SURVEY DESCRIPTION AND THE



ACRE

ACRE

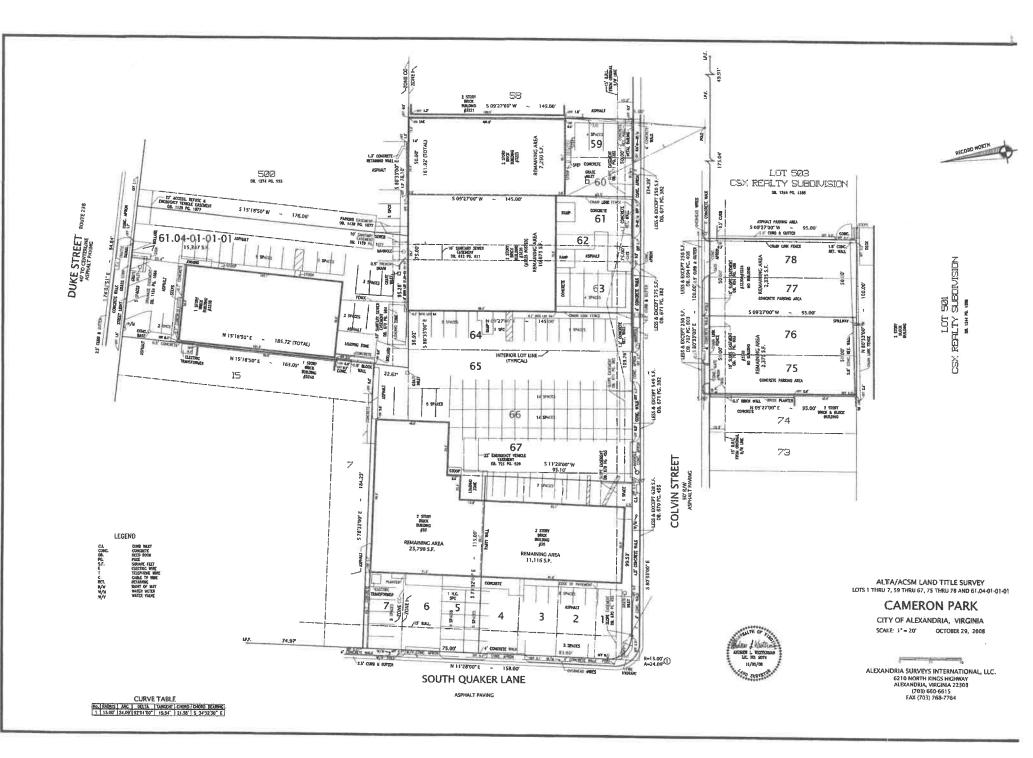
ALTA/ACSM LAND TITLE SURVEY LOTS 1 THRU 7, 59 THRU 67, 75 THRU 78 AND 61,04-0

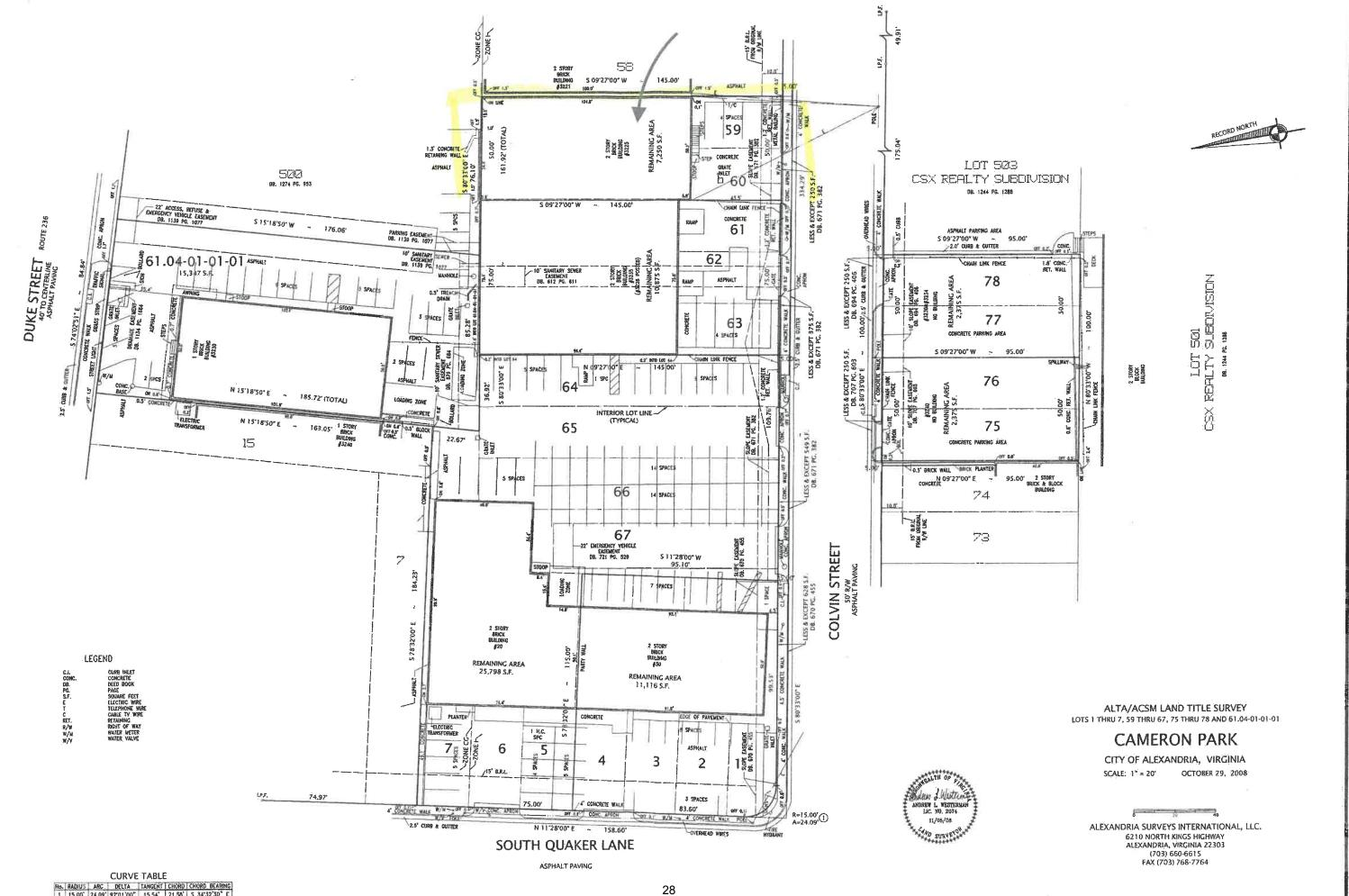
### **CAMERON PARK**

CITY OF ALEXANDRIA, VIRGINIA SCALE: N/A OCTOBER 31, 2008

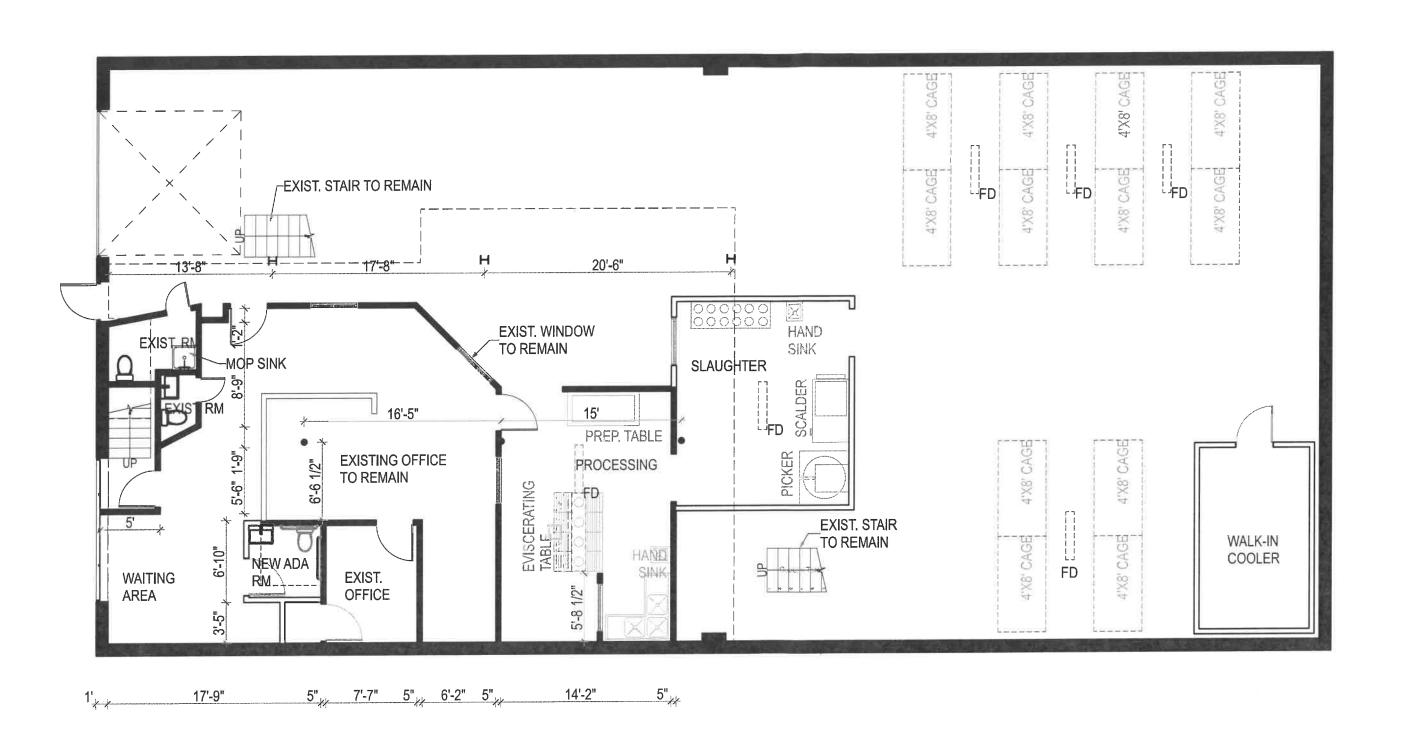
ALEXANDRIA SURVEYS INTERNATIONAL, LLI 6210 NORTH KINGS HIGHWAY ALEXANDRIA, VIRGINIA 22303 (203) 660-6615 FAX (703) 768-7764

AREA TABULATION	N				
3230 DUKE STREET LOT 61.04-01-01-01	15,347 S.F. QR	0.3523 ACRE	3230~34 COLVIN STREET LESS & EXCEPT REMAINING AREA	5,000 S.F. 250 S.F. 4,750 S.F. D	R 0.1090
20 S. QUAKER LANE LESS & EXCEPT REMAINING AREA	26,347 S.F. 549 S.F. 25,798 S.F. OR	0.5922 ACRE	3240 COLVIN STREET LESS & EXCEPT	5,000 S.F. 250 S.F	
30 S. QUAKER LANE LESS & EXCEPT REMAINING AREA	11,744 S.F. 628 S.F. 11,116 S.F. OR	0.2552 ACRE	REMAINING AREA	4,750 S.F. 0	R 0.1090
3225 COLVIN STREET LESS & EXCEPT REMAINING AREA	7.500 S.F. 250 S.F. 7.250 S.F. OR	0.1664 ACRE			
3235 COLVIN STREET LESS & EXCEPT REMAINING AREA	11,250 S.F. 375 S.F. 10,875 S.F. OR	0.2497 ACRE			
3235 COLVIN STREET LESS & EXCEPT REMAINING AREA	11,250 S.F. 375 S.F. 10,875 S.F. OR	0.2497 ACRE			



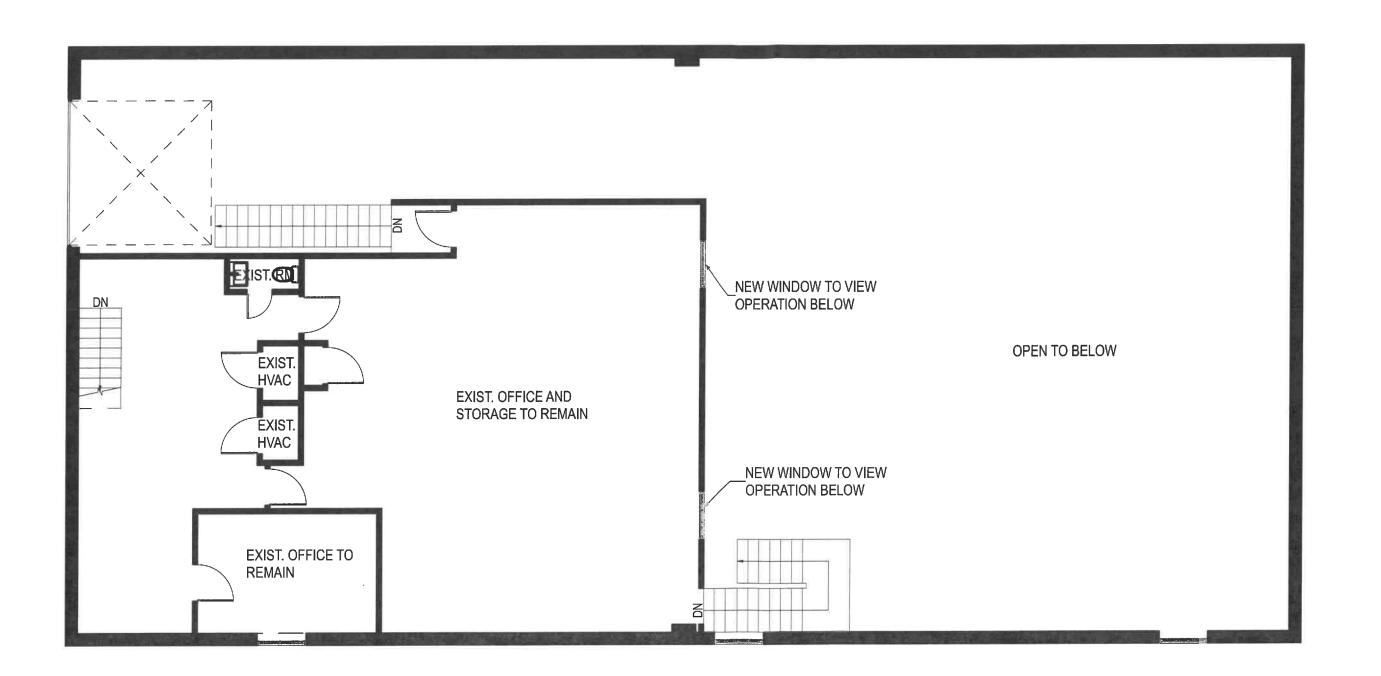


No. RADHUS ARC DELTA TANGENT CHORD CHORD BEARING 1 15.00' 24.09' 92'01'00" 15.54' 21.58' S 34'32'30" E









1	2ND FLOOR PLAN	
A-101	SCALE: 1/8" = 1'-0"	

SABA POLII TRV MARKET	a   12/2
2	O/18
3225 COLVIN STREET ALEXANDRIA VA 22314	RELEASE E SI
2ND FLOOR	DATE: UP SET











# NO to a slaughterhouse in Old Town

## Melissa Murphy <mmurphychc@gmail.com>

Tue 3/5/2019 12:15 PM

Inbox

To:PlanComm < PlanComm@alexandriava.gov >;

## Dear Planning Commission:

I recently learned of the special use permit application #2018-0117 for poultry butchery. It will be discussed at your meeting tonight Docket #4. I am unable to attend this evening so I am emailing to express my opposition to this application.

The City of Alexandria has a national reputation for being an animal-loving community. We do not need a slaughterhouse here. I only learned of this proposal today, as I don't believe it has been widely publicized. I will get the word out among the animal-friendly residents of Alexandria and expect to receive more opposition.

Yours sincerely, Melissa Murphy Alexandria Resident

# Chicken slaughterhouse

## Lisa velenovsky < lvelenovsky@gmail.com>

Tue 3/5/2019 2:52 PM

To:PlanComm < PlanComm@alexandriava.gov >;

Dear Planning Commission,

I recently learned of a proposal on tonight's docket to consider a chicken slaughterhouse inside the City of Alexandria.

As a resident of the city, I am opposed to this proposal 2018-0117.

Lisa Hayashi 3503 Russell road Alexandria, Va 22305

Sent from my iPhone

## Colvin St butchery SUP

## Deborah Cureton <debcureton@earthlink.net>

Tue 3/5/2019 3:01 PM

To:PlanComm < PlanComm@alexandriava.gov >;

Members of the Alexandria Planning Commission,

As a resident of the City, I am very much dismayed and concerned with the proposal to grant a special use permit to allow the slaughtering of live animals in our community. I am disgusted with the thought that this City would permit such an operation in a city that promotes itself as being animal friendly. Slaughter houses are notorious for their inhumane treatment of animals, not to mention the environmental and safety worries of how this business will dispose of the animal wastes and the water and sewage runoff from its sanitation chemicals. Managing and operating safe and humanely run slaughter houses is a complicated business and I wonder to what extent the City has the expertise and sufficient resources to properly oversee and ensure that the high risks of this operation are minimized and properly contained. In my opinion, a business that slaughters live animals is not an operation that is appropriate for the City of Alexandria and is best left to state licensed slaughter facilities.

Deborah Cureton Alexandria, Virginia 22314

# Docket Item #4 Special Use Permit #2018-0117

## LORRAINE REFUTO < lorrainerefuto@comcast.net>

Tue 3/5/2019 3:48 PM

To:PlanComm < PlanComm@alexandriava.gov >;

We are <u>against</u> the special use permit to operate a retail shopping establishment and a butchery with live poultry at 3225 Colvin Street. Alexandria, VA does not need this.

Lorraine and George Refuto

## Special Use Permit #2018-0117

## Vivien Bacon < vivien\_bacon@yahoo.com>

Tue 3/5/2019 3:16 PM

To:PlanComm < PlanComm@alexandriava.gov >;

Dear Planning Board - I am emailing concerning the Special Use Permit Application #2018-0117 to open a poultry butchery (slaughterhouse) on Colvin Street in Alexandria. This is being discussed at your meeting tonight. I wish to express my opposition to this application. The City of Alexandria is well known as an animal friendly City so this goes against everything we stand for . I am also distressed that this has been kept very quiet in the community and will be a total surprise to many residents - I have informed many and know they are opposing it as well. Please do the right thing and DO NOT give this Special Use Permit.

Vivien Bacon

Alexandria resident

Sent from my iPhone