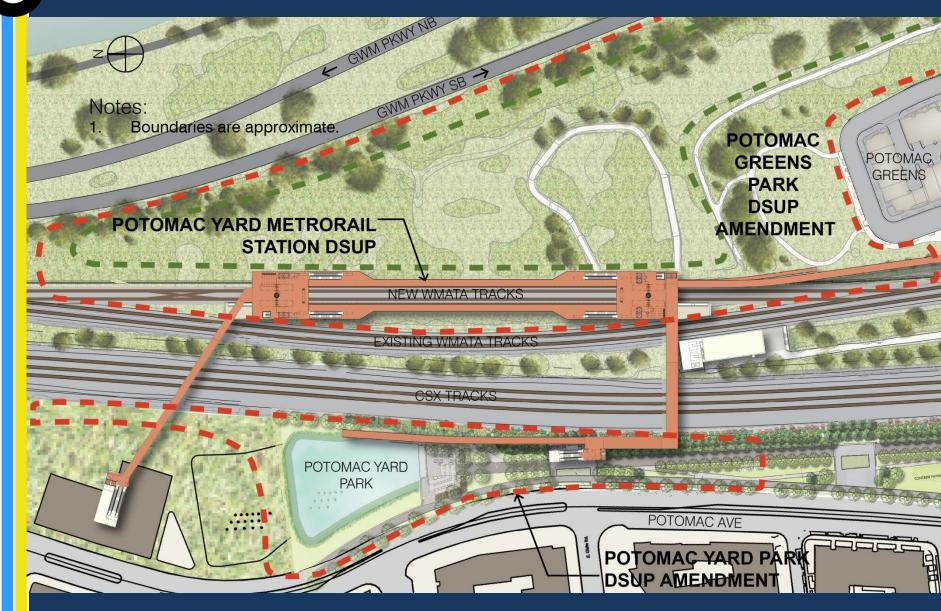
POTOMAC YARD METRORAIL STATION

Update to City Council December 8, 2015

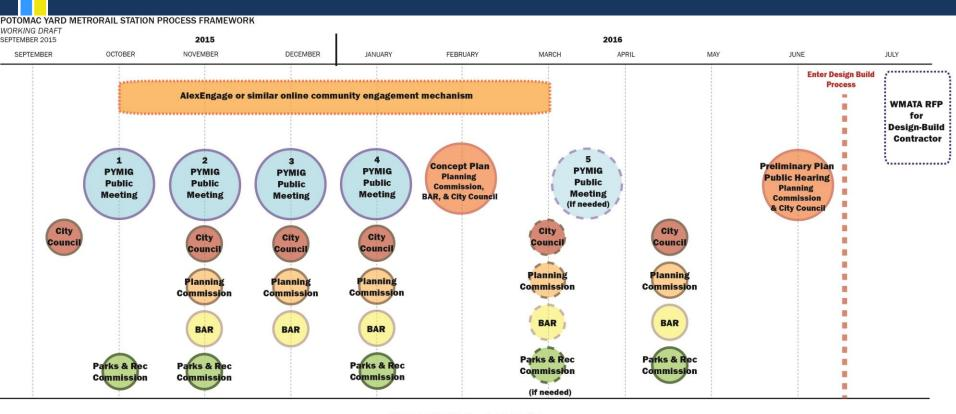


CITY APPROVALS





PROCESS



WORKING DRAFT

Note: This framework is a working draft and is subject to change





Station Enclosure Form Options Split Form - Geometric

RENDERED VIEW LOOKING NORTHWEST









POTENTIAL VIEW FROM SOUTHBOUND PARKWAY LOOKING SOUTHWEST - 10 YEARS GROWTH OF NEW PLANTS (SUMMER)





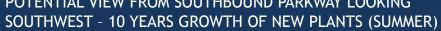
STATION ENCLOSURE FORM OPTIONS SINGLE FORM - GEOMETRIC

RENDERED VIEW LOOKING NORTHWEST













STATION ENCLOSURE FORM OPTIONS SINGLE FORM - CURVILINEAR

RENDERED VIEW LOOKING NORTHWEST









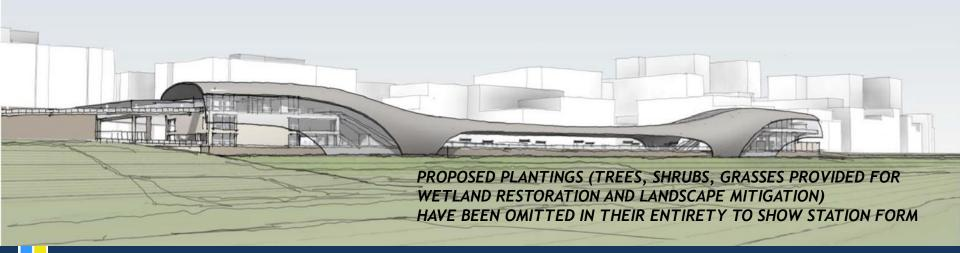
POTENTIAL VIEW FROM SOUTHBOUND PARKWAY LOOKING SOUTHWEST - 10 YEARS GROWTH OF NEW PLANTS (SUMMER)





STATION ENCLOSURE FORM OPTIONS SINGLE FORM - CURVILINEAR (ALTERNATE)

RENDERED VIEW LOOKING NORTHWEST









POTENTIAL VIEW FROM SOUTHBOUND PARKWAY LOOKING SOUTHWEST - 10 YEARS GROWTH OF NEW PLANTS (SUMMER)



POTOMAC GREENS PARK CONCEPTS



Option 1

Nature Play + Play Structure Large, Flexible Open Space



Option 2

Picnic Grove + Tables Shelter for Picnics Play Mounds + Play Structure



Option 3

Shelter for Picnics +
Performances
Playground for Different Ages
Picnic Table



NEXT STEPS

- Refine design concepts
- Develop park program
- Update Boards and Commissions
- Finalize EIS
- Next PYMIG Meeting: December 14





QUESTIONS?

For more information, visit: www.alexandriava.gov/PotomacYard

