BAR Case # 2015-00338

ADDRESS OF PROJECT: 516 Cameron Street, Alexandria, VA 22314	
TAX MAP AND PARCEL: 064.04-09-43 ZONING: RM	
APPLICATION FOR: (Please check all that apply)	
CERTIFICATE OF APPROPRIATENESS	
PERMIT TO MOVE, REMOVE, ENCAPSULATE OR DEMOLISH (Required if more than 25 square feet of a structure is to be demolished/impacted)	
WAIVER OF VISION CLEARANCE REQUIREMENT and/or YARD REQUIREMENT CLEARANCE AREA (Section 7-802, Alexandria 1992 Zoning Ordinance)	TS IN A VISION
WAIVER OF ROOFTOP HVAC SCREENING REQUIREMENT (Section 6-403(B)(3), Alexandria 1992 Zoning Ordinance)	
Applicant: I Property Owner Dusiness (Please provide business name & contact per	son)
Name: David and Sue Wilkes	
Address: 516 Cameron Street, Apt. 1	
City: Alexandria State: VA Zip: 22314	
Phone: (703) 405-9996 E-mail : sue.e.wilkes@us.ibm.com	
Authorized Agent (if applicable): Attorney	
Name: <u>N/A</u> Phone:	
E-mail:	
Legal Property Owner:	
Name: Same as Applicant	
Address:	
City: State: Zip:	
Phone: E-mail:	
Yes    ✓    No    Is there an historic preservation easement on this property?      Yes    ✓    No    If yes, has the easement holder agreed to the proposed alterations?      Yes    ✓    No    Is there a homeowner's association for this property?      Yes    ✓    No    Is there a homeowner's association for this property?      Yes    ✓    No    If yes, has the homeowner's association approved the proposed alterations	?

If you answered yes to any of the above, please attach a copy of the letter approving the project.

1



BAR Case # 2015-00238

NATURE OF PROPOSED WORK: Please check all that apply

EXTERIOR ALTERATION: Please check all that apply.	
	shutters
🖸 doors 🔄 windows 🔄 siding 🔤 s	shed
☐ lighting	
✓ other	
DEMOLITION/ENCAPSULATION	
SIGNAGE	

**DESCRIPTION OF PROPOSED WORK:** Please describe the proposed work in detail (Additional pages may be attached).

Rebuild front stoop—planned to rebuild brick steps and install iron railing, (may build using brick base with granite/limestone cap), not to extend farther than existing stairs. Rebuilding and railing to enhance safety and aesthetic of property.

#### SUBMITTAL REQUIREMENTS:

Items listed below comprise the **minimum supporting materials** for BAR applications. Staff may request additional information during application review. Please refer to the relevant section of the *Design Guidelines* for further information on appropriate treatments.

Applicants must use the checklist below to ensure the application is complete. Include all information and material that are necessary to thoroughly describe the project. Incomplete applications will delay the docketing of the application for review. Pre-application meetings are required for all proposed additions. All applicants are encouraged to meet with staff prior to submission of a completed application.

Electronic copies of submission materials should be submitted whenever possible.

**Demolition/Encapsulation :** All applicants requesting 25 square feet or more of demolition/encapsulation must complete this section. Check N/A if an item in this section does not apply to your project.

	N/A
1	
1	
	Ē

- Survey plat showing the extent of the proposed demolition/encapsulation.
- Existing elevation drawings clearly showing all elements proposed for demolition/encapsulation.
  Clear and labeled photographs of all elevations of the building if the entire structure is proposed
  - \_\_\_\_ to be demolished.
  - Description of the reason for demolition/encapsulation.
  - Description of the alternatives to demolition/encapsulation and why such alternatives are not considered feasible.

# BAR Case # 10/15-00.338

Additions & New Construction: Drawings must be to scale and should not exceed 11" x 17" unless approved by staff. All plans must be folded and collated into 12 complete 8 1/2" x 11" sets. Additional copies may be requested by staff for large-scale development projects or projects fronting Washington Street. Check N/A if an item in this section does not apply to your project.

2		Scaled survey plat showing dimensions of lot and location of existing building and other structures on the lot, location of proposed structure or addition, dimensions of existing structure(s), proposed addition or new construction, and all exterior, ground and roof mounted equipment.
		FAR & Open Space calculation form.
		Clear and labeled photographs of the site, surrounding properties and existing structures, if
		applicable.
	1	Existing elevations must be scaled and include dimensions.
	$\checkmark$	Proposed elevations must be scaled and include dimensions. Include the relationship to
		adjacent structures in plan and elevations.
$\square$		Materials and colors to be used must be specified and delineated on the drawings. Actual
		samples may be provided or required.

- Manufacturer's specifications for materials to include, but not limited to: roofing, siding, windows, doors, lighting, fencing, HVAC equipment and walls.
- For development site plan projects, a model showing mass relationships to adjacent properties and structures.

**Signs & Awnings:** One sign per building under one square foot does not require BAR approval unless illuminated. All other signs including window signs require BAR approval. Check N/A if an item in this section does not apply to your project.

	N/A	
		Linear feet of building: Front: Secondary front (if corner lot):
	1	Square feet of existing signs to remain:
		Photograph of building showing existing conditions.
	$\Box$	Dimensioned drawings of proposed sign identifying materials, color, lettering style and text.
		Dimensioned drawings of proposed sign identifying materials, color, lettering style and text. Location of sign (show exact location on building including the height above sidewalk). Means of attachment (drawing or manufacturer's cut sheet of bracket if applicable).
$\Box$		Means of attachment (drawing or manufacturer's cut sheet of bracket if applicable).
		Description of lighting (if applicable). Include manufacturer's cut sheet for any new lighting
		fixtures and information detailing how it will be attached to the building's facade.

Alterations: Check N/A if an item in this section does not apply to your project.

- N/A
  Clear and labeled photographs of the site, especially the area being impacted by the alterations, all sides of the building and any pertinent details.
- Manufacturer's specifications for materials to include, but not limited to: roofing, siding, windows, doors, lighting, fencing, HVAC equipment and walls.
- Drawings accurately representing the changes to the proposed structure, including materials and overall dimensions. Drawings must be to scale.
- An official survey plat showing the proposed locations of HVAC units, fences, and sheds.
- Historic elevations or photographs should accompany any request to return a structure to an earlier appearance.

BAR Case # 2015-00338

ALL APPLICATIONS: Please read and check that you have read and understand the following items:

- I have submitted a filing fee with this application. (Checks should be made payable to the City of Alexandria. Please contact staff for assistance in determining the appropriate fee.)
- I understand the notice requirements and will return a copy of the three respective notice forms to BAR staff at least five days prior to the hearing. If I am unsure to whom I should send notice I will contact Planning and Zoning staff for assistance in identifying adjacent parcels.
- I, the applicant, or an authorized representative will be present at the public hearing.
- I understand that any revisions to this initial application submission (including applications deferred for restudy) must be accompanied by the BAR Supplemental form and 12 sets of revised materials.

The undersigned hereby attests that all of the information herein provided including the site plan, building elevations, prospective drawings of the project, and written descriptive information are true, correct and accurate. The undersigned further understands that, should such information be found incorrect, any action taken by the Board based on such information may be invalidated. The undersigned also hereby grants the City of Alexandria permission to post placard notice as required by Article XI, Division A, Section 11-301(B) of the 1992 Alexandria City Zoning Ordinance, on the property which is the subject of this application. The undersigned also hereby authorizes the City staff and members of the BAR to inspect this site as necessary in the course of research and evaluating the application. The applicant, if other than the property owner, also attests that he/she has obtained permission from the property owner to make this application.

APPLICANT OR AUTHORIZED AGENT:

e Wilkes	Digitally agreed by Sue What DN: chr6bue Wilkes, o, ou, emell-sue e wilkes@us.ftm com, cr45 Date: 2015.09.20.15.49:12-04:00'
Sue Wilkes	
1/2015	
	1

### OWNERSHIP AND DISCLOSURE STATEMENT Use additional sheets if necessary

<u>1. Applicant.</u> State the name, address and percent of ownership of any person or entity owning an interest in the applicant, unless the entity is a corporation or partnership, in which case identify each owner of more than ten percent. The term ownership interest shall include any legal or equitable interest held at the time of the application in the real property which is the subject of the application.

Name	Address	Percent of Ownership
<sup>1.</sup> David & Sue Wilkes	516 Cameron Street, Alexandria, VA	100%
2.		
3.		

2. Property. State the name, address and percent of ownership of any person or entity owning an interest in the property located at \_\_\_\_\_\_616 Commerce Street, Alexandria, VA 22314 \_\_\_\_\_\_(address), unless the entity is a corporation or partnership, in which case identify each owner of more than ten percent. The term ownership interest shall include any legal or equitable interest held at the time of the application in the real property which is the subject of the application.

Name	Address	Percent of Ownership
<sup>1.</sup> None		
2.		
3.		

3. Business or Financial Relationships. Each person or entity indicated above in sections 1 and 2, with an ownership interest in the applicant or in the subject property are require to disclose any business or financial relationship, as defined by <u>Section 11-350 of the Zoning Ordinance</u>, existing at the time of this application, or within the12-month period prior to the submission of this application with any member of the Alexandria City Council, Planning Commission, Board of Zoning Appeals or either Boards of Architectural Review. All fields must be filled out completely. Do not leave blank. (If there are no relationships please indicated each person or entity and "None" in the corresponding fields).

For a list of current council, commission and board members, as well as the definition of business and financial relationship, click here.

Name of person or entity	Relationship as defined by Section 11-350 of the Zoning Ordinance	Member of the Approving Body (i.e. City Council, Planning Commission, etc.)
1. None		
2.		
3.		

NOTE: Business or financial relationships of the type described in Sec. 11-350 that arise after the filing of this application and before each public hearing must be disclosed prior to the public hearings.

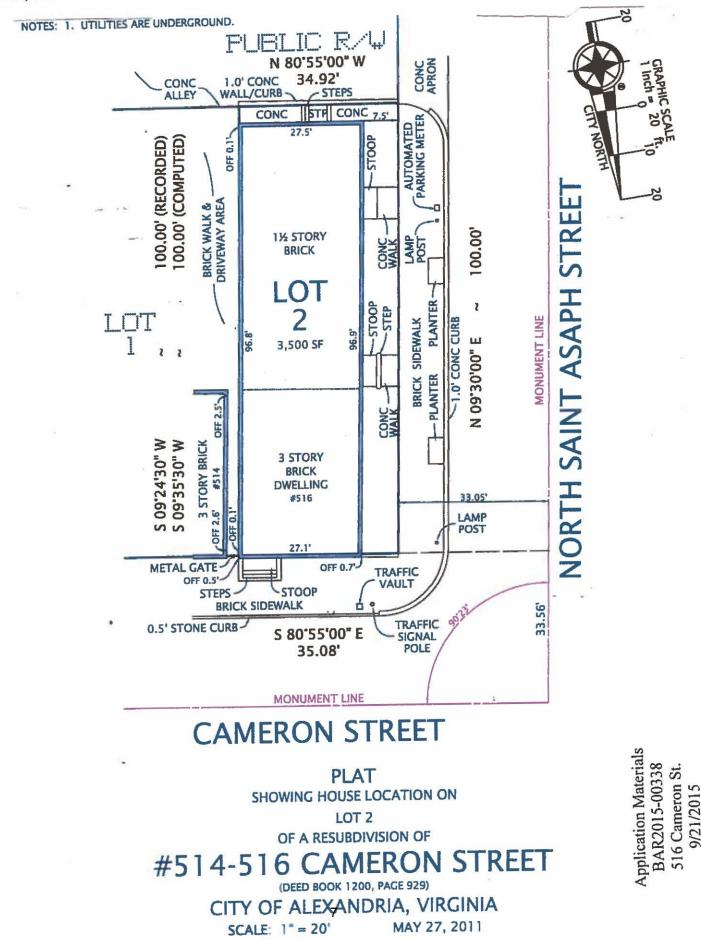
As the applicant or the applicant's authorized agent, I hereby attest to the best of my ability that the information provided above is true and correct.

09/21/2015	Sue Wilkes	Sue Wilkes Diversity of the Annual Superior State Annual Superior State Annual Superior Superior State Annual Superior S
Date	Printed Name	Signature


### 516 Cameron Street



516 Cameron Street Survey Plat



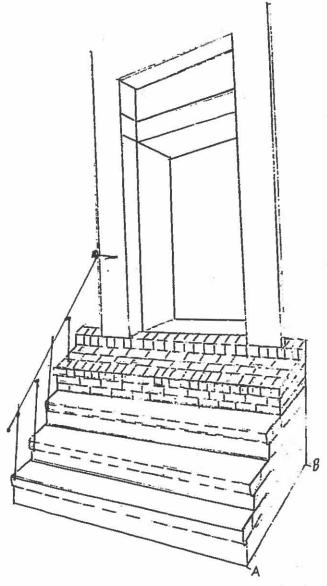
## 516 Cameron Street Existing Front Stoop



## Proposed Front Stoop



#### 516 Cameron Street Proposed Brick Stoop and Handrail



Distance between Point A and Point B is 48"

Step Number	Rise Height*		Width**		Length***	
(from street)	Current	Proposed	Current	Proposed	Current	Proposed
1	12.00" left 8.75" right	7.125" left 3.125" right	9.5*	12" (incl. 1.5" overhang)	90.25	103" (incl. 0.5" extensions)
2.	8.25″	7.125"	10	12" (incl. 1.5" overhang)	90.25	103" (incl. 0.5" extensions)
3	7.5"	7.125"	31.5"	12" (incl. 1.5" overhang)	90.25	103" (incl. 0.5" extensions)
4	(none)	7.125"	(none)	18" (incl. 1.5" overhang)	(none)	103" (incl. 0.5" extensions)
Landing (Vestibule)	NA	NA	58″	58"	88.5"	88.5"

Total height off of current sidewalk remains unchanged

\* Total width of each step is wider, but primarily due to larger overhang of each

\*\*\* Total length of steps is wider to allow for handrail