

Union Street Corridor Study

City Council
December 15, 2012



Project Goals and Challenges

 Evaluate existing conditions for all modes.

 Identify specific strategies to ensure that Union Street fosters connections.

 Enhance safety and balance the needs of all modes.



Recommendation Development Process



Data Collection & Analysis

- Multi-modal traffic counts
- Daily traffic counts
- Field observations
- Crash data analysis
- On-street parking
- Motorcoach observations
- Delivery truck observations



- Trail Intercept Surveys
- Stakeholder Interviews
- Waterfront Commission Meetings
- Public Meeting
- City Staff Working Sessions



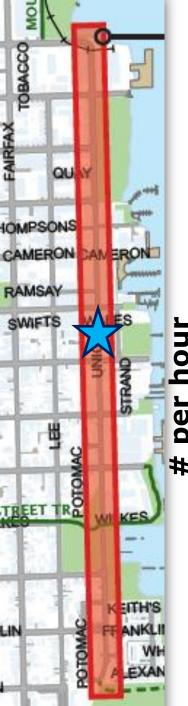
Create & Refine Ideas





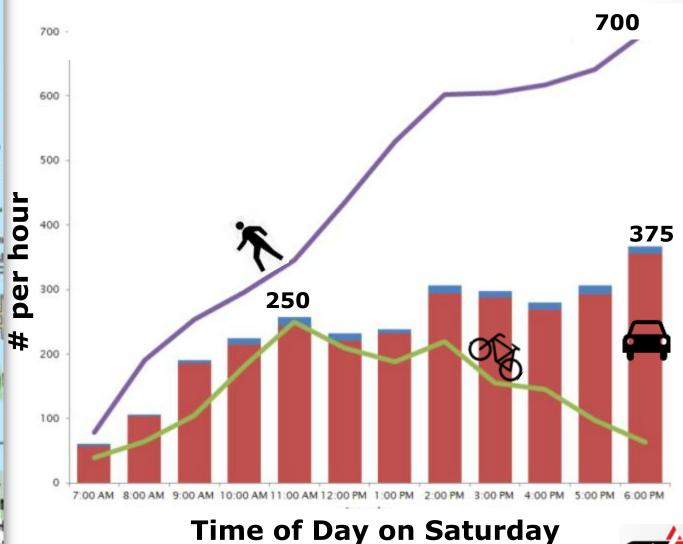
Recommendations





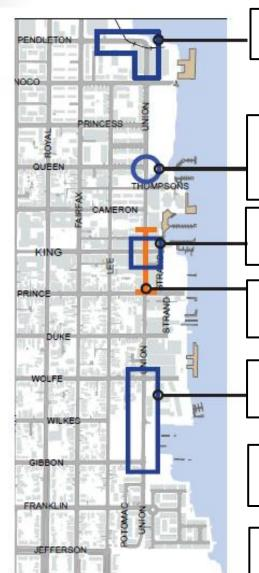
<u>Union Street Today</u> Multi-Modal Volumes











Mt. Vernon Trail Connection

Transition between Bike Lanes & Shared Lanes

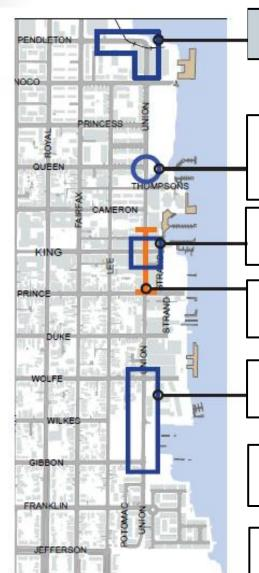
Intersection of King & Union St

Pilot Part-Time Parking

Windmill Hill Park Improvements

Increase Traffic Enforcement





Mt. Vernon Trail Connection

Transition between Bike Lanes & Shared Lanes

Intersection of King & Union St

Pilot Part-Time Parking

Windmill Hill Park Improvements

Increase Traffic Enforcement

Mt. Vernon Trail Connection - Issues





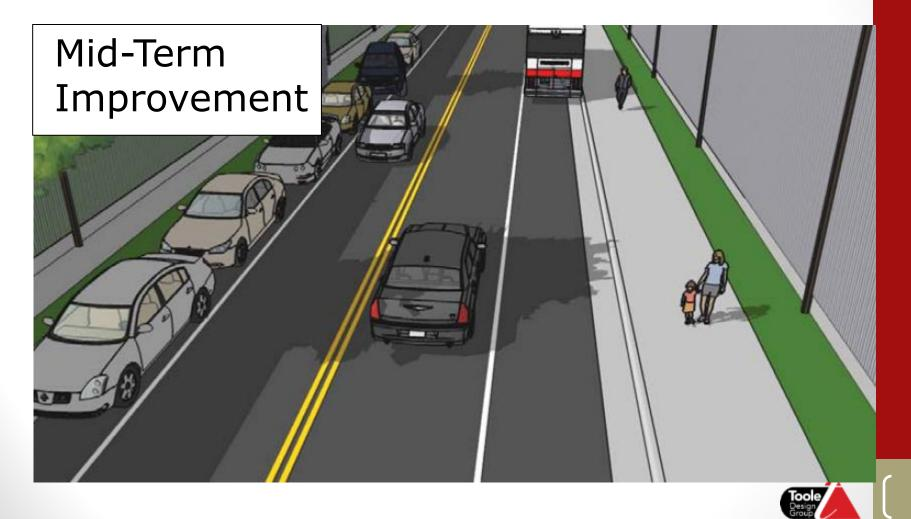






Mt. Vernon Trail Connection Pedestrian space on east side of Union St





Mt. Vernon Trail Connection Improvement: Eliminate Crosswalk

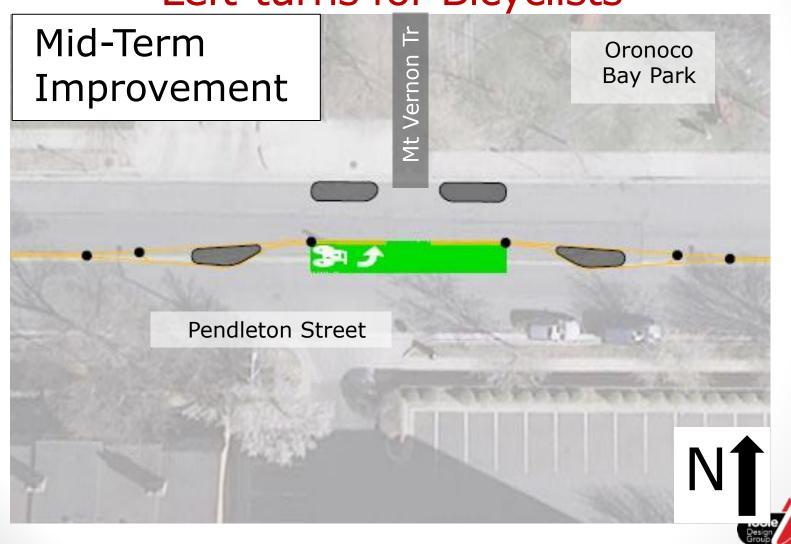
Eliminate crosswalk





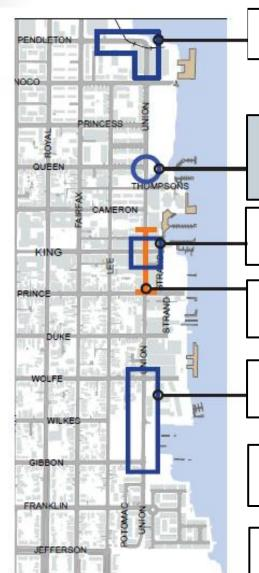












Mt. Vernon Trail Connection

Transition between Bike Lanes & Shared Lanes

Intersection of King & Union St

Pilot Part-Time Parking

Windmill Hill Park Improvements

Increase Traffic Enforcement

Transition between Bike Lanes & Shared Lanes

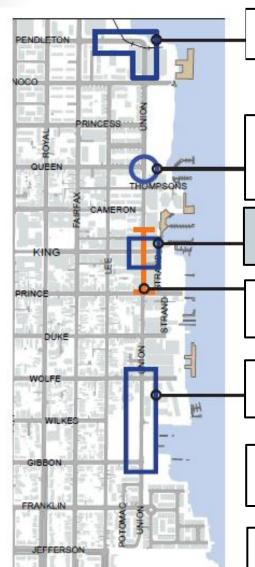












Mt. Vernon Trail Connection

Transition between Bike Lanes & Shared Lanes

Intersection of King & Union St

Pilot Part-Time Parking

Windmill Hill Park Improvements

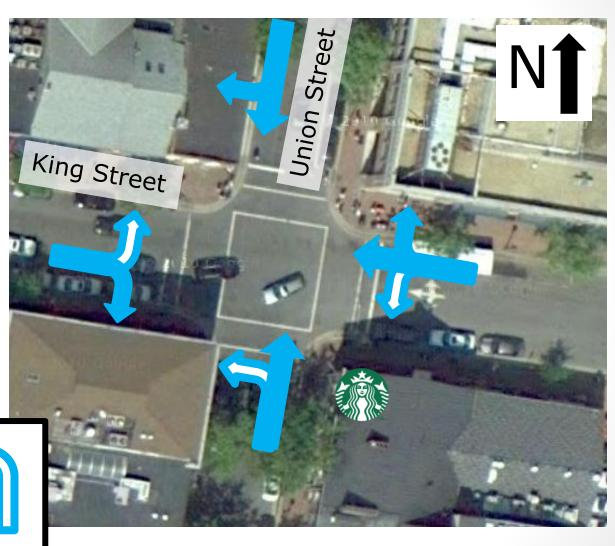
Increase Traffic Enforcement

King & Union Street: Short-term



PILOT LEFT-TURN RESTRICTIONS



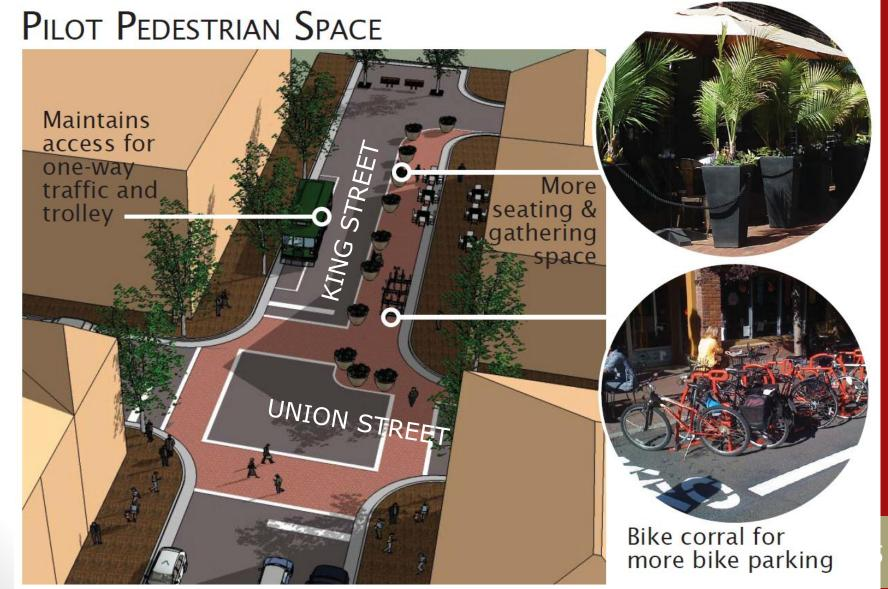


Restricted Left-Turn



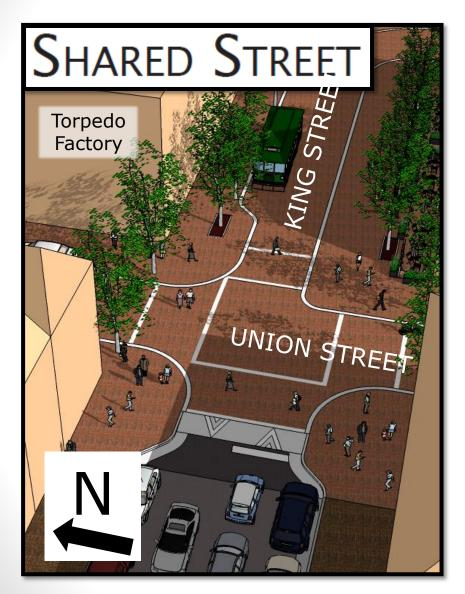
King & Union Street: Short-term





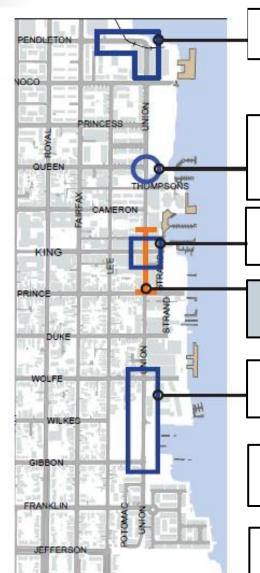
King & Union Street: Long-term





- Limited access on unit block of King Street (transit and emergency vehicles)
- Expanded seating, gathering and circulating space
- Street and sidewalk at the same level (Union Street from Prince to Cameron/Unit Block of King Street)





Mt. Vernon Trail Connection

Transition between Bike Lanes & Shared Lanes

Intersection of King & Union St

Pilot Part-Time Parking

Windmill Hill Park Improvements

Increase Traffic Enforcement



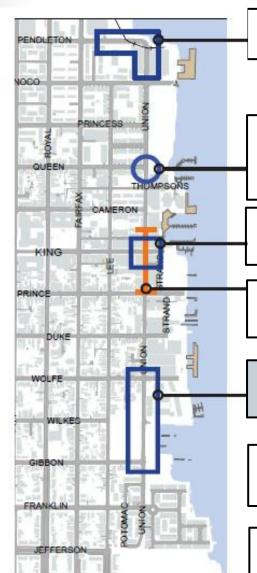
Pilot Part-Time Parking











Mt. Vernon Trail Connection

Transition between Bike Lanes & Shared Lanes

Intersection of King & Union St

Pilot Part-Time Parking


Windmill Hill Park Improvements

Increase Traffic Enforcement



Windmill Hill Park

- Union Street & Gibbon Street Raised Intersection
- Union Street @ Wilkes Street Tunnel Raised Crosswalk

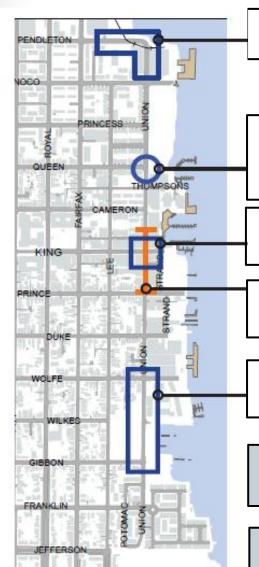


Windmill Hill Park

Raised Crosswalk @ Wilkes Street Tunnel Conceptual Improvement







Mt. Vernon Trail Connection

Transition between Bike Lanes & Shared Lanes

Intersection of King & Union St

Pilot Part-Time Parking

Windmill Hill Park Improvements

Traffic Management & Enforcement



Concept Development Framework:

- Change is needed
- Pedestrians are the priority
- Unique solutions for different areas
- Continue to serve all users





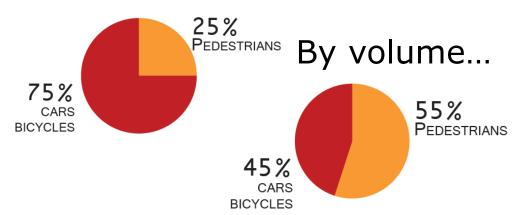
Long-term Improvements



How is Union Street distributed today?



By space...



Long-term Improvement Alternatives

Unique Solutions for Different Areas

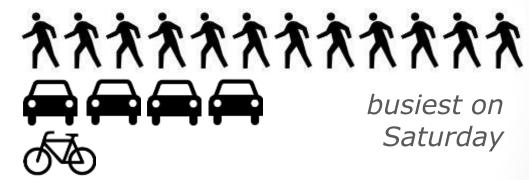






consistent throughout week





busiest on Saturday





consistent throughout week

Long-term Improvement Recommendation





Keep Existing/No Change

Pendleton to Cameron

Shared Street

Cameron to Prince


Keep Existing/No Change

Prince to Jefferson















Questions?

