

Flood Mitigation Action Plan

Consideration of Stormwater Utility Fee Ordinance and Adoption of

City Council Legislative Meeting January 12, 2021





Staff recommends that City Council:

- □ Pass the proposed ordinance to increase the Stormwater Utility Fee on first reading, and schedule it for public hearing, second reading, and final passage on January 23, 2021; and
- □ Receive the Interdepartmental Flooding Management Task Force recommendations and authorize the City Manager to implement the recommendations.



E RGINIE

- 2018: Virginia's wettest year on record, 20"+ over normal
- July 8, 2019: Regional Flood
- July 23, 2020: Local Flash Flood
 - 60-80% of monthly avg in 30 minutes
- Sept. 10, 2020: Local Flash Flood
 - 2.5-4" with rates up to 3"/hr in 10 mins
 - Daily rainfall record at National Airport
- Increase in reported problems of property damage



Radar, September 10







- Assembled to **urgently address** recent flash flooding from climate-change-induced severe rain events
- ➤Six-week work period
- > Developed recommendations for:
 - 1. Budget
 - 2. Programs & Legislation
 - 3. Early Warning & Communications
- Extensive neighborhood-level engagement ongoing to hear residents' concerns and identify additional needs

Recommendation #1 (Budget): Approve a 100% SWU Fee rate increase with additional, varying increases in subsequent fiscal years



Increase bond capacity and reprogram water quality funding

Reflects Council directive on November 16 to **be more** aggressive

Bill fee increase in two steps to generate **\$14.8** million this calendar year:

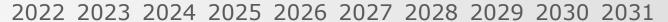
- May 2021 (FY2021)
- October 2021 (FY2022)

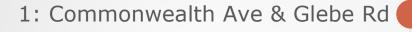
Increase of \$283.8 **million** in resources to apply to needs over the next 10 years

Budget

Funding* Timeline for Capacity Projects

(*for Planning & Budgeting Purposes, by fiscal year)





2: Ashby St & Glebe Rd

3: Hooffs Run Culvert Bypass

4: Edison St & Dale St

5: Dewitt Ave

6: E Mason Ave


7: Notabene Dr & Old Dominion Blvd

8: Mt Vernon Ave, E Glendale Ave, E Luray...

9: E Monroe Ave & Wayne St

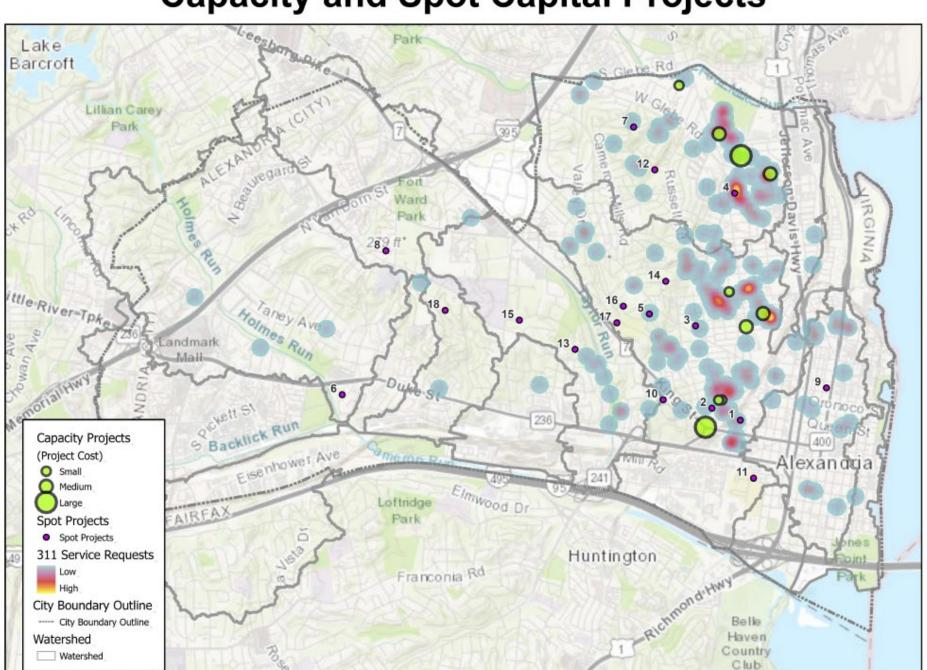
10: Russell Rd & W Rosemont Ave

11: Russell Rd & W Rosemont Ave (south)



For illustrative purposes only

Capacity and Spot Capital Projects





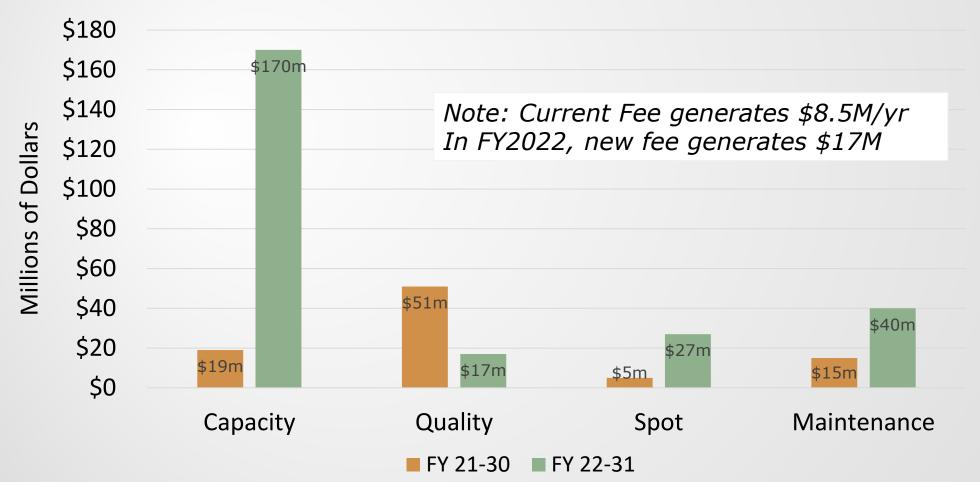
Key Outcomes



Mitigation Element	Current	Proposed	Change
Capacity Projects	\$19M over 10 years (3 projects)	\$170M over 10 years (11 projects)	+\$151M over 10 years (+6 FTEs)
Spot Improvement Projects	~\$0.5M/year (3-5 projects/yr)	~\$2.5M/year (8-11 projects/yr)	+\$2M/year (+2 FTEs)
Stream & Channel Maintenance	\$0.5M/year	\$0.9M/year	+\$0.4M/year
State of Good Repair	\$1M/year	\$2.5M/year	+\$1.5M/year (+4 FTEs)
Pilot Grant Program	\$0	\$750,000/year	\$750,000/year

Reprioritized Stormwater Management Plan

Change in spending from prior 10-yr. plan, plus added resources





* Recommendation #2a (Programs): Develop a pilot grant program and technical assistance program to incentivize flood mitigation on private property.



Pilot Grant Program

- Partial reimbursement for flood-proofing on private property
- Retroactive to July 2019
- Examples include floodproof doors, windows, and walls
- Program to be developed before FY 2022

Technical Assistance Program

- Help residents assess cause of flooding and identify potential solutions
- Complements pilot grant program
- Program has been initiated





Legislative priorities approved by Council on December 8, 2020:

- ✓ Increase Stormwater Local Assistance (SLAF) funding and evaluating scoring criteria to capture stormwater capacity needs
- ✓ Joint Subcommittee on Inland and Urban Flooding
- ✓ Authority to use City-sponsored grant funds on private property for flood protection measures that have a public benefit
- ✓ Authority to regulate modifications to single-family detached residential structures where land disturbance is <2,500 ft²

★ Recommendation #3a (Early Warning): Enhance the City's flood early warning systems by taking the following actions by Summer 2021:





Add new stream and flow gauges



Upgrade rainfall data collection and flood warning systems



Enhance
alert
capabilities
to reach
more
residents



Increase flood-related weather alerts



Explore a real-time stream gauge dashboard



Expand flood warning road signage




Recommendation #3b (Communications): Develop an enhanced outreach and communications strategy related to flooding.



Adopt a program brand (tentatively: "Be Flood Ready Alexandria")

Outreach

Social media engagement



Streamlined flooding webpage

Periodic flooding eNewsletter

Neighborhood meetings

Alex311 updates



Thank you! Questions?